



Table of Contents

Community Resources

Tillamook County 4-5
Agriculture5
Ports of Tillamook County6
Facts
Fairgrounds8
Tillamook Bay Community College8
Employers9
U.S. Highway 101 Touring: Mileage,
Driving Times & Lighthouses10
Waterways Beauty & Bounty11
Museums 12-13

Towns

Manzanita	14
Nehalem	15
Wheeler	16
Rockaway Beach	17
Barview	18
Garibaldi	19
Bay City	20
Tillamook	21
Oceanside	22
Netarts	23
Beaver	24
Hebo	25
Cloverdale	26
Pacific City	27
Neskowin	28

Key Services

Advertiser Directory	46
Accommodations, RV/Camping.	30
Airports	32
Ambulance	
Arts Organizations	32
Business Resources	32
Business Services	32
Fire Departments	
Churches	33
Fraternal Organizations	33
Golf Courses	33
Government	
Hospitals / Clinics	36
Libraries	36
Museums	36
News Media	36
Non-Profit Organizations	38-40
Parks	
Post Offices	41
Recreation Programs	41
Road Conditions	41
Schools	41
Senior Services	42
Service Clubs	42
Transit Services	44
Utilities	
Water Districts	44-46

View our on-line Flip-book for direct links to advertisers' Websites or Social Media accounts.

TILLAMOOK COUNTY ALMANAC 2020

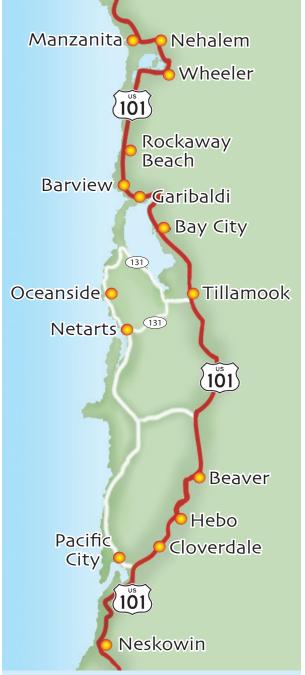
Business & Community Resource Guide is a publication of the Headlight Herald and Country Media. Inc. 1906 Second Street, Tillamook, OR 97141 503-842-7535 • www.TillamookHeadlightHerald.com

To advertise contact Katherine Mace, headlightads@countrymedia.net or call 503-842-7535

 ${\sf Editorial\ Content:\ Headlight\ Herald,\ Joe\ Warren,\ Cody\ Mann,\ Hilary\ Dorsey}$



Cover Photo: Brad Mosher Graphic Design: Stephania Baumgart





Tillamook County

Tillamook County is defined largely by its geography and topography. Early on, its forests, rich grass and fisheries created a thriving, resource-based economy. Its geographic isolation created a close-knit community noted for self-reliance.

As the county's natural resources industries undergo transition and the area's economic base expands,



BLUE HERON FRENCH CHEESE COMPANY



SHOP ONLINEBlueHeronOregon.com

its population continues to take pride in its interdependence and collective independence.

History

Tillamook County was established Dec. 15, 1853, on lands previously part of Clatsop, Yamhill and Polk counties.

It was the 12th county in Oregon to be organized.

Its name comes from the Killamuk Indians, who were native to the area.

In 1866, the town of Lincoln was renamed Tillamook to stay consistent with the post office's name.

An election in 1873 chose Tillamook as the county seat. In 1875, the county rented an office in the general store to house government offices. In 1889, a courthouse was built, which was destroyed by fire in 1903. Only the county clerk's vault and its stored records were saved. A new courthouse was built at the same site in 1905 and replaced again in 1933.

County government's leadership positions already in place when Oregon became a state were the three county commissioners (including the county judge), probate judge, sheriff, clerk, treasurer, assessor, school superintendent and coroner.

Other officers and boards subsequently established were surveyor (1860), stock inspector (1895), school district boundary board (1899), veterinarian (1910), health officer (1912), fair board (1913), agricultural agent (1915), dairy herd inspector (1917), dog-control districts (1919) and engineer (1925).

Resources

Tillamook County's 1,125 square miles include nine rivers, four bays and 75 miles of coastline.

There are miles of sandy beaches, beautiful vistas and a variety of recreational opportunities, including fishing, crabbing, clamming, beachcombing, hiking and ocean charter trips.

The county's thousands of acres of forested hills offer opportunities for hunting, camping and off-road vehicles. Its wetlands are home to a large variety of animals, fish and birds.

The State of Oregon, the U.S. Bureau of Land Management, the U.S. Forest Service, County of Tillamook and private timber companies control more than 90 percent of the land.

Fishing once was a major industry in the county, but



Photo provided by Tillamook Forest Center

now agriculture, timber harvesting and tourism dominate the local economy.

The Tillamook State Forest is a key aspect of the county's economy. The 500,000-acre forest was replanted after being wiped out by disastrous fires in the 1930s and 1940s. Those trees have now begun to come of age, helping to drive growth in timber harvesting and processing, and supporting local education through timber revenues.

The county encompasses seven incorporated cities and three school districts.

There are more than 380 miles of roads under county jurisdiction.

Mild summers and wet winters characterize the climate. Annual rainfall averages more than 90 inches. Average temperatures range from 42 degrees in January to 58 degrees in July.

People

Reflecting their agricultural roots, native residents can be reserved and practical by nature, but exhibit generosity and selflessness in times of crisis or need.

The community cherishes its pioneer heritage; descendents of pioneer families continue to be leaders in the community.

In recent years, Tillamook County's various communities have begun to expand with the arrival of a growing number of newcomers from urban areas, attracted to the area's spectacular beauty and lower cost of living.

North Tillamook County

North Tillamook County stretches from Bay City on the south up to the city of Manzanita, then on to the tucked-away community of Neahkahnie near the Clatsop County line.

It's an area noted for its spectacular scenery and string of coastal villages, each with its own personality.

Because it was long isolated from the rest of the state by coastal mountains, north Tillamook County's history has been closely tied to its bays, which provided early access for settlers and commerce.

Although Capt. Robert Gray is credited with being the first Euro-American to land in Tillamook Bay, in 1788, it was not until the middle of the next century that white settlers came to live in the area.

North County's beauty has long attracted visitors. One of the earliest tourist developments was the planned community of Bayocean, founded by real estate developer Thomas Irving Potter, who vacationed on the Oregon coast in 1906 and was enchanted by the Tillamook Spit and its spectacular view of the sea. He and his father bought the land and set out to create "the Atlantic City of the West," calling it Bayocean Park.

The community had a hotel, grocery and bowling alley — and the largest indoor saltwater swimming pool on the West Coast. Hundreds of lots were sold and homes constructed

But Potter's dream turned out to be built on sand ... literally. Construction in 1917 of a north jetty at the mouth of Tillamook Bay changed the ocean's tidal action; the Tillamook Spit began to wash away. By 1920, the town had begun to slip into the sea. One by one, the buildings vanished.

By 1952, Bayocean was gone.

Another north county landmark is Neahkahnie Mountain, which stands 161 feet above the ocean. Tales of buried

treasure, marooned Spaniards, galleons laden with beeswax candles and the like have attracted visitors here for decades.

South Tillamook County

When settlers arrived in the Nestucca Valley in the 1870s, it was populated by Indian tribes from the Nestuggas. In 1876, they were forced from their homes to a reservation on the Salmon River.

From 1880 to 1926, the south Tillamook County area equaled or exceeded many coastal centers in population. Early pioneers arrived via the Little Nestucca River or by one of three steamers traveling the rivers, bays and bars from San Francisco to Astoria. Pioneers also crossed the mountains by rough trails lacking bridges.

Descendants of those early settlers still live in the area. Sport and commercial salmon fishing have always played a significant role in the south county economy. Most commercial fishing used set nets in the Nestucca River, but in 1926, a statewide voter initiative closed the river to commercial fishing. So fisherman switched to 20-foot dory boats, which they launched in the surf off the beach at Cape

The Great Depression and WWII left the region with only a handful of residents. The Coast Guard had a horse patrol in Pacific City, to warn of enemy attack, during the 1940s. Dairy farming was the only consistent mainstay in the lower

Kiwanda in Pacific City.

Nestucca Valley.

However, the dory fleet boomed to 600 boats, with Pacific City sporting five boat builders in the 1960s. At that time, the village ranked among the top three ports on the Oregon coast for

commercial landing of salmon.

In the 1970s, the U.S. Air Force closed its base on Mount Hebo, leading to a decline in the area's population and payroll.

Then, 1980 brought a drastic reduction in the salmon harvest for both recreational and commercial fisher-



Photo provided by Alexis Hunter alexishunterphotography. smuqmuq.com

men. The dory fleet declined to 100 regular boats.

Now, since the turn of the 21st Century, south county has seen a dramatic influx of second-home buyers sparking a building boom, particularly in Pacific City.

Pacific City is a popular vacation destination with a thriving tourism economy - and home to Pelican Brewery and the Dory Fleet.

Diverse Agriculture Activity

t's often said that Tillamook County has more cows than people. And if you looked only at the thousands of dairy animals dotting the landscape, you might be tempted to believe that dairy is the county's only agricultural activity. But Tillamook County's agriculture, while certainly dominated by dairy, nonetheless is quite diverse.

According to U.S. Census data, there were 333 farms of all types in Tillamook County in 2002, covering 39,526 acres, or 28 percent of the land. In 2012, the number dipped to 280 farms

Of the 333 farms in 2002, 146 were devoted to dairy; 83 raised beef cattle; and 75 had cattle, sheep, hogs, chickens, goats, aquaculture or some other form of animal production.

In addition, there were 13 greenhouse or nursery operations, with 148,000 square feet under glass, and 24 farms that raising various crops. The average net cash income per farm was \$75,301.

In 2002, 159 farms reported they employed a total of 839 workers, with a combined payroll of \$9.2 million.

The Census reported that the average farm size in Tillamook County was 119 acres. Four farms covered 1,000 acres or more. The largest grouping, which accounted for 143 operations in 2002, consisted of farms between 50 and 179 acres in size.

The total value of all agricultural products sold in 2012 was \$117,141,000, with the average amount per farm be-



Photo provided by Blue Heron

ing \$418,361. The average farm size grew to 131 acres.

According to the Census, the value of dairy products sold totaled \$79.2 million. The sale of cattle and calves added another \$5.1 million.

According to Oregon State University (OSU), the value of the county's agricultural products had risen to \$99 million by 2004.

OSU estimated the value of dairy products sold from Tillamook County in 2004 to be \$99 million.

Dairy History

According to Oregon state archives, the dairy industry began in Tillamook County in the 1860s. By the 1870s, there were large herds on the prairies and river bottoms. Farmers were shipping 60-pound kegs

of butter to western Yamhill County on packhorses.

By 1890, the dairy industry in Tillamook County was second only to lumbering.

In 1909, the farmers of 10 Tillamook County cheese factories formed a cooperative to control cheese quality. By 1968, all of the cheese factories in Tillamook County had consolidated and cheese making became centralized at the present-day site, built in 1949.



LOCAL FOOD MARKET featuring regional farmers, fishers, & producers

Shop for local produce, dairy, eggs, meat, & more! Pay with cash, credit, or SNAP/EBT

> Find out more: 503-815-2800 www.foodrootsnw.org @foodrootsnw

Ports of Tillamook County

The Port of Tillamook Bay

The Port of Tillamook Bay boasts the largest, fully serviced industrial park on the Oregon coast.

The park encompasses 1,600 acres of land zoned for airport and industrial use. It's the site of the former Tillamook U.S. Naval Air Station, which was home to one of the blimp squadrons that patrolled the Pacific Coast during World War II. The industrial park generates roughly \$2 million a year in revenue for the district and operates on a \$5-6 Million dollar budget.

The Port is located on land that was formerly occupied by the U.S. Naval Air Station — the home of blimp squadron during World War II. During the war, the facility consisted of two massive blimp hangars, administrative and residential quarters and more than 1,600 acres of land. The station was decommissioned in 1948 and has evolved into the core of Tillamook County's industrial sector in the 60 years since.

Along with the other NAS facilities, the Port also had jurisdiction of the Navy's 5.5-mile railroad spur, which connected with the Southern Pacific Railroad in downtown Tillamook.



The Southern Pacific line over the Coast range had been built between 1906 and 1911. But as Southern Pacific began to step away from that line in later years, the Port began operating it from Tillamook to Batterson in 1983. When Southern Pacific decided to abandon the operation in 1990, the Port purchased the entire line to Schefflin, with help from the state lottery.

It stretched 95 miles from Tillamook, up the coast to Wheeler, then east through the Coast Range to the Portland area. It hugged the mountainsides along the Salmonberry River and included river crossings and wooden trestles — some 200 feet high.

The Port continued operating the railroad until December of 2007, when flood waters from a major storm destroyed large sections of the roadbed in the mountainous area of the Salmonberry River Canyon. Prior to the storm, the railroad had hauled freight six days a week, carrying lumber and feed grains.

The port currently has warehouse, manufacturing, T-hangars and office space available for lease, along with acreage ranging from under an acre to more than 80 acres in size, most of those parcels with utilities.

The port's tenant roster includes Near Space Corporation, Stimson Lumber Co., FedEx, UPS, Frito Lay, JW Merc, Zwald Vending, Hallco Industries Inc. Pacific Forest Management Inc, Sierra Springs and Silkwood Fitness among others.

Airport

Amenities

5,001 ft. long main runway (13-31) 2,900 ft. alternate runway (01-19) Medium Intensity Runway Lights (MIRL) Precision Approach Path Indicator lights (PAPI)

Global Positioning System non-precision approach/departure, beacon, wind cone and segmented circle airport marker system, Automated Weather Observation System III (AWOS) including state-of-the-art meteorological sensors to determine wind, visibility, cloud height, pressure and temperature. Local access weather available by calling 503-842-8792

Generous tie-down apron, security fencing, fuel farm with 100 LL AV or Jet A aviation fuel; and supplies, 24/7 cardlock fuel system available (Exxon). Passenger waiting area and rest rooms at the Fixed Base Operator located on the west side of the airport at mid-field. Hangars onsite (capacity for 40 aircraft); space available for hangar construction with long-term lease.

Air Museum

Starting in 2015, The Port of Tillamook resumed operation of the Tillamook Air Museum, which houses Navy Aircraft, Naval Air Station memoriabilia, a movie theater, gift shop, kids play area, events space and always changing exhibits. Stop by today!

The Port of Garibaldi

The Port of Garibaldi is the closest seaport to Portland and was established in 1910.

The port is home to key businesses in the city of Garibaldi, as well as the U.S. Coast Guard, which has operated a lifesaving station in Garibaldi since the 1930s. (It was originally located at Barview.).

Port property also houses an RV park, restaurants, fishing charters, shrimp, crab and fish processing facilities, a lumber mill and recreational businesses along with an events tent that houses music acts during Garibaldi Days.

The marina at Garibaldi has moorage for 300 vessels and serves as the base of operations for several commercial fishermen and charter operations. The marina also has a public boat launch for people wishing to fish, crab or get to the Pacific Ocean.

Port property also features the Garibaldi Lions Club's Lumbermen's Park and an antique train display. A port-area walking path is a popular draw for local residents as well as visitors.

A \$16.1-million federal stimulus funding project capped the Tillamook Bay north jetty, thereby improving bar conditions for boats entering the ocean. In the summer of 2009, crews dredged the entrance to the Garibaldi harbor. That work was financed with \$700,000 in stimulus funds. In 2013-14, the Port of Garibaldi's Commercial Avenue wharf was rebuilt — from the water up. The wharf had been in use since the 1940s.

The Port of Nehalem

The primary role of the Port of Nehalem, established in 1909, is to maintain the navigation channel and markers in the Nehalem River.

The port is supported by property taxes within its district, which covers the extreme north end of Tillamook County.

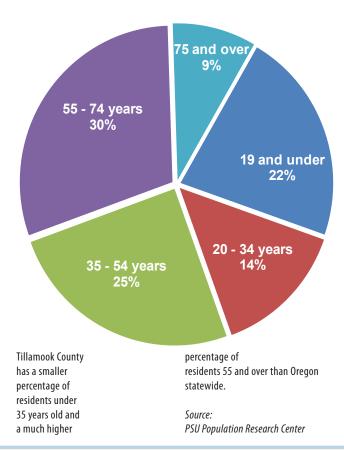


Photo by Cody Manı

Tillamook County Facts

SUMMARY OF ASSESSMENT 2018-19 Tax Year TILLAMOOK COUNTY (REAL MARKET ASSESSED TAX BOND NET TAX SCHOOL DISTRICTS VALUE VALUE RATE RATE (per \$1000) (per \$1000) SCHOOL DIST 9 2,298,528,515 1,708,516,594 5.0969 0.7502 \$9,613,160.09 SCHOOL 56 2.919.740.397 2,093,217,515 4.5002 0.5384 \$10,574,823.11 NESTUCCA VALLEY #101 1,654,922,932 1,243,798,059 4.8580 1.6234 \$8,019,874.03 SCHOOL 63 4.963.460 3,916,427 5.0022 0.5614 \$20,862.77 WILLAMETTE ESD 4,963,460 3,916,427 0.2967 0.0000 \$1,107.05 NW REGIONAL ESD 6,873,191,844 5.045.532.168 0.1538 0.0000 \$763,969.35 TILLAMOOK BAY CC 6,878,155,304 5,049,448,595 0.2636 0.1377 \$2,007,870.52 CITIES CITY OF BAY CITY 177,161,900 129,443,460 2.4375 0.3881 \$365,754.67 CITY OF GARIBALDI 146.268.475 106.389.610 4.1968 0.4463 \$460,869.47 CITY OF MANZANITA 781,177,513 518,111,646 0.4233 0.0000 \$225,437.26 CITY OF NEHALEM 44,785,422 36,477,252 1.4658 0.0000 \$53,468,32 CITY ROCKAWAY BEACH 533.628.615 \$414,129.64 419,159,793 0.9880 0.0000 CITY OF TILLAMOOK 506,142,117 401,618,908 1.8021 0.0000 \$644.334.22 CITY OF WHEELER 73,382,998 52,418,677 \$178,160.73 2.2213 1.1775 **RURAL FIRE DISTRICTS** GARIBALDI RFD 153,832,324 115,594,842 0.4813 0.0000 \$55,635.58 NEDONNA RF 130,914,401 99,290,875 0.3000 \$29,787.54 0.0000 NESTUCCA RFD 1,477,620,055 1,110,421,350 0.9176 0.0000 \$1,019,429.95 NETARTS-OCEANSIDE RF 590,162,750 469,509,327 1.6207 0.0000 \$760,933.35 TILLAMOOK FIRE DIST 1,584,494,805 1,155,024,147 0.6999 0.0000 \$777,897.30 CANNONBEACH RFD 17,533,160 10,986,984 0.4731 0.0937 \$6,227.41 N LINCOLN FIRE & RES 1.5183 \$49,953.20 31,151,250 26,744,361 0.3495 NEHALEM BAY FIRE & RESCUE 1,582,194,925 1,090,811,287 1.1500 0.0000 \$1,271,067.89 **SANITARY DISTRICTS** CLOVERDALE SAN DIST 20,361,894 16,556,613 0.1726 0.0000 \$2,857.70 NETARTS-OCEANSIDE SD 538,279,555 \$959,129.47 429,255,873 0.0360 2.1984 PACIFIC CITY JW-SA 557,355,129 432,913,455 0.0000 0.7741 \$335,118.56 NEH BAY WASTEWATER 1,477,936,869 1,020,744,890 0.4088 0.0000 \$423,193.66 NESKOWIN REG SAN AUTH 321,550,049 244,965,310 0.5900 0.0000 \$144,529.77

Population By Age



Tillamook County Cities	Population
Manzanita	598
Nehalem	271
Wheeler	414
Rockaway Beach	1,312
Garibaldi (w/Barview)	779
Bay City	1,466
Tillamook	4,958
Netarts	958
Oceanside	338
Cape Meares	143
Beaver	193
Hebo	218
Cloverdale	305
Pacific City	963
Neskowin	156

Tillamook County Fairgrounds

The Tillamook County Fairgrounds was established in 1891, initially at a site on Third Street near what is now the downtown area. It moved to its current 68-acre site in 1928.

In addition to choreographing the annual county fair, the fairgrounds host many public events and community activities.

There are 27 buildings, including the main exhibit hall, a convention center and auditorium with a commercial kitchen, tennis courts and roller skating rink. There are four livestock barns, horse stables, indoor and outdoor riding arenas, 4-H dormitory with kitchen, assorted service structures, and a half-mile racetrack with grandstand seating for 4,000 spectators.

The county fair is the biggest annual draw to the fairgrounds, but the facilities bustle year-round. It was highlighted as one of the 10 best county fairs in the nation by USA Today in 2010. An annual highlight is the Pig 'N'



Ford races, an event involving Model T Fords and live pigs that has to be seen to be believed. Another crowd favorite is the daily series of live Pari Mutuel horse racing followed by three nights of top rated mainstage entertainment and a Demolition derby for the finale. All of which are Free with your paid admission. Fun for the whole family.

Among the largest public events held at the

Fairgrounds is the Tillamook County Rodeo in June; Bulls & Broncs in March; The black and white, Jersey and Holstein state show; holiday and Spring craft bazaars; Gun & Knife show and the Headlight Herald's 'Home and Garden Show' in April. Numerous other organizations host dinner and auction banquets throughout the year.

The fairgrounds provide multiple rental facilities for meetings, weddings, Quinceanera's, birthday & Skate parties, Jeep rallies, car shows and swap meets. We have space for almost any Occasion.

Tillamook County Fairgrounds
4603 E 3rd St., Tillamook, OR, 97141
P.O. Box 455, Tillamook OR, 97141
Phone: (503) 842-2272
Fax: (503) 842-3314
Email: Tillamookfair@tillamookfair.com

Website: tillamookfair.com

Tillamook Bay Community College

Tillamook Bay Community College campus at the east edge of town is more than a state-of-the-art educational facility, say local officials.

It's another example of what state Senator Betsy Johnson calls Tillamook's renaissance.

Tillamook County voters approved a \$9.9-million public bond measure in May 2007, with a \$4.9-million state match, to fund the community college's construction, in addition to creating planned satellite facilities in north and south Tillamook County, which opened in 2013.

The College provides postsecondary education and career technical training and offers: Associate of Applied Science degrees, transfer college credit,

continuing education and non-credit courses that support workforce training, and pre-college learning, English for Speakers of Other Languages, and GED preparation courses.

In 2015, the TBCC Board of Education met with local partners, donors, local and state officials and community members to break ground on the new



Partners for Rural Innovation Building. The Partners building, located on Third Street across from the Tillamook County Fairgrounds, opened in February of 2017. It is the new home of OSU Extension Service, OSU Open Campus, provides the classroom space for TBCC's Agriculture and Natural Resources degree program and has offices for Tillamook County Economic Development, TBCC's Small Business Development

Center and Visit Tillamook Coast. The building brings together the county's agricultural and natural resource educators and economic and business development partners under one roof to gain a more effective system of collaborative resource sharing. Together they support innovation, entrepreneurialism, job readiness and post-secondary degree attainment for citizens of Tillamook County.

Major Tillamook-Area Employers

Tillamook County Creamery Association, with 500 employees, is a 100-year-old farmer-owned cooperative producing premium quality products that include cheese, ice cream, yogurt, butter and sour cream.

4185 U.S. Highway 101 N., Tillamook (503) 842-4481, Website: tillamookcheese.com

Tillamook Regional Medical Center employs approximately 400 people and is part of Adventist Health, a not-for-profit, faith based health care system. TRMC operates a hospital and five rural health clinics located in Tillamook, Manzanita, Pacific City and Lincoln City. Services include emergency and urgent care, primary care, surgical services, women's and family health and specialties such as cardiology, ENT, oncology, orthopedics, ophthalmology, pulmonology and urology.

1000 Third St., Tillamook

(503) 842-4444, Website: tillamookregionalmc.org

Tillamook Country Smoker has been creating beef jerky and snack products since 1975. The company is a third-generation family business and employs 250 people.

8250 Warren Ave., Bay City (503) 377-2222, Website: tcsjerky.com

Tillamook Lumber Company provides framing lumber, kilndried lumber and clear-grade products, along with paper wrap,

bar coding and WWPA grading services. A Hampton affliate, Tillamook Lumber employs approximately 215 individuals.

3111 Third St., Tillamook, (503) 842-6641 Website: hamptonaffiliates.com

Nestucca Ridge Development was formed in 1991 and employs about 150 workers. The company is owned by Mary J. Jones and Jeff Schons, both of Pacific City, and includes Nestucca Ridge Construction, Pelican Pub and Brewery, and the Inn at Cape Kiwanda.

9005 Nestucca Ridge Rd., Pacific City, (503) 965-7779

One of two large grocers in Tillamook, **Safeway**, **Inc.**, employs 80 to 100 people at its location on Fourth Street. Along with regular grocery items, the store also has fresh bakery, deli and produce items, and an in-store pharmacy.

1815 Fourth St., Tillamook, (503) 842-4608 Website: safeway.com

Rosenberg Builders Supply employs approximately 60 people; provides knowledgeable, helpful service in all it's departments, from the foundation to the roof, Rosenberg's has all your home needs covered.

2 North Main Avenue, Tillamook (503) 842-4434

Website: rosenbergbuilderssupply.com

Tillamook County School District #9

The school district serves almost 2000 students with approximately 250 full or part-time employees.

2510 1st Street, Tillamook, OR 97141 (503) 842-4414, Website: tillamook.k12.or.us

Timber Industry

To say that timber is a critical component of Tillamook's economy is an understatement. More than 90 percent of Tillamook County's 1,125 square miles is controlled by the State of Oregon's Forestry Department, the U.S. Bureau of Land Management, the U.S. Forest Service, Tillamook County and private timber companies. Most of this land is forested, with an estimated market value of \$3.8 billion.

The Oregon Employment Department reports that forestry and logging contributed 219 jobs and \$11.1 million in wages in 2018. In 2017, wood-products milling and manufacturing added another 365 jobs and \$19.3 million in wages (statistics exclude sole proprietors).

Combined, that's 6.2 percent of the workforce growth and 8.4 percent of the earnings in the county.

Not surprisingly, five of the county's largest employers are directly tied to the forest: Tillamook Lumber with 190 workers; Stimson Lumber with 120; Northwest Hardwoods, 70; Fallon Logging, 130; and Oregon Department of Forestry, 58.



MILEAGE & DRIVING TIMES for U.S. Highway 101 Color Kev: Wa. Cannon Beach Westport, Wa. Beach, \ Mileage Lincoln City Brookings Pacific City Newport Tillamook Florence Coos Bay Seaside Astoria **Driving Times** Long hours:minutes 186 109 19.2 89.8 65.4 85.9 3.38 25.6 235 134 17 Astoria 8:22 :34 6:09 4:59 2:30 3:57 2:02 :23 1:23 1:50 338 314 107 229 355 251 322 273 504 156 205 **Brookings** 8:22 7:48 2:32 3:36 5:49 8:36 5:12 6:24 7:58 6:55 9:31 25.6 314 207 158 84.4 44 109 65 8.9 40 108 Cannon Beach :34 7:48 • 5:25 4:15 2:02 :55 2:37 1:34 :14 1:03 2:17 235 107 207 49 123 248 98.2 145 215 167 320 Coos Bay 6:09 2:32 5:25 1:10 3:23 6:11 2:47 3:59 5:30 4:30 7:53 74.1 186 156 158 49 199 49.3 96 166 118 266 Florence 4:59 3:36 4:15 1:10 2:14 5:02 1:37 2:49 4:20 3:21 6:24 92.4 43.9 109 229 84.4 123 74.1 125 24.9 22 192 Lincoln City 2:30 5:49 2:02 3:23 2:14 . 2:51 :37 :39 2:10 1:10 4:13 248 33 19.2 355 44 199 125 150 106 81.4 80.2 Long Beach, Wa. 8:36 :55 2:51 :28 6:11 5:02 3:25 2:22 :42 • 1:43 1:39 134 205 109 98.2 49.3 24.9 150 46.7 117 68.6 217 Newport 3:57 5:12 2:37 2:47 1:37 :37 3:25 2:44 1:13 1:45 4:48 89.8 251 65 145 96 22 106 46.7 73 24.5 172 **Pacific City** 1:41 2:02 1:34 2:49 :39 3:44 6:24 3:59 2:22 1:13 :41 • 17 322 8.9 215 166 92.4 33 117 73 48.6 99.7 Seaside :23 7:58 :14 5:30 4:20 2:10 :42 2:44 1:41 2:06 1:02 273 81.4 68.6 48.6 65.4 40 167 118 43.9 24.5 148 Tillamook 1:03 1:10 1:23 6:55 4:30 3:21 1:43 1:45 :41 1:02 3:09 85.9 504 108 320 266 1.92 80.2 217 172 99.7 148 Westport, Wa. 1:50 9:31 2:17 7:53 6:24 4:13 1:39 3:44 4:48 2:06 3:09

Aberdeen Ocean Shores Grays Harbor Westport [12] Lighthouse Raymond 3 (101) Ocean Park Washington **Long Beach** Cape Disappointment Chir Chinook Seaside Gearhart Tillamook Rock Lighthouse Astoria Longview 30 Lighthouse Cannon Beach Arch Cape Manzanita Wheeler 26 **Portland Rockaway Beach** Cape Meares Lighthouse Tillamook Netarts (101) 18) 3 **Pacific City** Oregon **Lincoln City** Salem Gleneden Beach Depoe Bay Newport Yaquina Bay Toledo Lighthouse South Beach 20 Waldport **Yachats** [101] Heceta Head Eugene **Florence** Gardiner Umpqua Reedsport Lighthouse Winchester Bay 38) **North Bend** Coos Bay Cape Arago Charleston Lighthouse Coquille Roseburg Coquille River Bandon Cape Blanco Lighthouse Sixes **Port Orford** [101] **Grants Pass Gold Beach** 1993 **Brookings**

Olympia

LIGHTHOUSES

from north to south

Grays Harbor - 1898 Westport, Wash.

North Head - 1898 North Head, Wash.

Cape Disappointment - 1856 Cape Disappointment, Wash.

Tillamook Rook - 1881 Ecola State Park, Cannon Beach, Ore.

Cape Meares - 1890 Three Capes Scenic Loop, Tillamook, Ore.

Yaquina Head - 1873 3 Miles North of Yaquina Bay entrance, Newport, Ore. Yaquina Bay - 1871 Yaquina Bay State Park, Newport, Ore.

Heceta Head - 1894 North of Siuslaw River

Umpqua River - 1894 Winchester Bay, Reedsport, Ore.

Cape Arago - 1934 Gregory Point, Charleston, Ore.

Coquille River - 1896 Coquille River, Bandon, Ore.

Cape Blanco - 1870 Port Orford, Ore.

Waterways Provide Beauty, Bounty

ong before European descendants settled this area, Native Americans fed themselves — and fed themselves well — on local seafood.

Tillamook County continues to offer an abundance of seafood, from clams to Dungeness crab to salmon. And there's enough to sustain commercial seafood as well as the thriving charter and sport-fishing industries.

Superior recreational opportunities exist in our five watersheds! Approximately 200 miles of navigable water exists for every paddling skill-level from novice to advanced whitewater. A group of local citizens, the Tillamook County Water Trail Committee, has a shared vision since 2004 of developing a water trail system throughout Tillamook County. The Tillamook County Water Trail, a National Recreation Trail (as of 2012) is connected through signs, guidebooks/maps and access points providing a scenic and educational experience for recreational users. TEP facilitates the water trail project for this community-driven effort.

Currently in development is the Netarts Bay Water Trail. The public is welcome to attend meetings and paddle trips, or supply guidebook content including photographs, stories and/or information about the area's ecology, history or recreational value. Target date for the Netarts Water Trail Guidebook is December 2016. Please get involved by attending our summer events, reviewing our guidebook drafts or visit the Facebook page which offers more opportunities for community involvement.

Estuary Program

In 1987, as part of an amended Clean Water Act, the National Estuary Program (NEP) was created. This innovative program finds solutions to environmental problems in at-risk estuaries. These estuaries are important to the environmental and economic well-being of this country. NEP estuaries have been designated by Congress as of national significance and federal funds were allocated to create Estuary Programs to develop Comprehensive Conservation and Management Plans for these estuaries.

With 28 programs now in action, this approach has provided an important laboratory to test and refine the principles of watershed management. It is also among a handful of government programs that seek to involve citizens in decision-making and problem identification at the local level.

The Estuary Programs conduct scientific assessments in estuarine watersheds that identify priority problems and issues, bring local stakeholders to the table to craft strategies and solutions, and coordinate the work of many partners to implement those solutions.

Tillamook Bay is one of 28 estuaries included in this program. The Tillamook Estuaries Partnership is the local nonprofit organization responsible for implementing, along with partners, the Comprehensive Conservation and Management Plan that was developed for Tillamook Bay.

Tillamook Bay

Tillamook Bay is shallow, with an entrance channel, shipping terminal (at Garibaldi), several boat launches, wet/dry moorage, land leases at two port districts, industrial park, campgrounds and picnic areas. The cities of Bay City and Garibaldi are both located on Tillamook Bay.

In recent years, the sport-fishing industry has mushroomed at the Port of Garibaldi. Prohibitions and quotas stemming from concerns about over-fishing are rooted in the 1960s, when gillnet and trawl fishing were banned in Tillamook Bay. Thirty years later, the designation of coho salmon as an endangered species, coupled with increased restrictions on catching bottomfish, contributed to a decline in the local fishing industry.

The flipside is an increase in the popularity of sport fishing, which also contributes to the area's tourism

In addition to the bay and the ocean, sports-fishing enthusiasts enjoy this region's rivers, including the Trask, Tillamook, Wilson and Kilchis, all of which empty into Tillamook Bay.

Dory Fleet

South Tillamook County, which has no traditional harbor, is home to the Pacific City dory fleet.

Fishermen began launching flat-bottomed dories from the beach south of Cape Kiwanda sometime around 1910. The cape, along with adjacent Haystack Rock, creates relatively calm departure and landing points for the boats.

By 1976, Pacific City was the second-largest salmon fishing port on the Oregon coast, with hundreds of dories launching from the beach on a daily basis.

But fishing restrictions also had an impact on the dory fleet, which today encompasses about 200 boats, both commercial and sport.

Sports fishermen also find salmon, steelhead and

29200 Hwy 101 N
Rockaway Beach, OR
503-368-5745
LIVE CAM • Open Daily
Salmon Fishing
Dock Crabbing
Fresh Seafood
Live Crab

Boat Rentals • RV Park Tent Camping Waterfront View • BAIT-TACKLE www.kellysbrightonmarina.com



cutthroat trout in the Nestucca River, which runs through much of south Tillamook County.

Nehalem River & Bay

Located on the river up Oregon Route 53 is the Oregon Department of Fish and Wildlife's Nehalem River Hatchery, which raises salmon and steelhead.

Three small marinas operate along Nehalem Bay, including Wheeler Marina, Jetty Fishery and Brighton Marina. Sports fishermen also launch their small boats from the ramp at Nehalem Bay State Park. The city of Nehalem is located on the Nehalem River, and Wheeler on Nehalem Bay.

Netarts Bay

Despite its small size, this estuary west of the city of Tillamook attracts numerous sports fishermen.

And it's home to Whiskey Creek Hatchery, operated by the non-profit Tillamook Anglers. Visitors to the hatchery can view spring chinook smolts and returning chum salmon.

Those planning to fish on Netarts Bay launch their boats from the Netarts Bay RV Park and Marina.





LIVE SEAFOOD —
BOAT RENTALS - CRABBING FISHING - CLAMMING - RVs TENTING - CABINS BAIT/TACKLE - BOAT LAUNCH
- BOAT MOORAGE - GENERAL

Nehalem Bay's Premier Recreation Destination

www.jettyfishery.com 503-368-5746

27550 Hwy 101 North Rockaway Beach, OR 97136 Follow us on Facebook And Instagram





46909

Tillamook County Museums

International Police Museum

The mission of the international police museum (IPM) is to collect, preserve, and exhibit police history with the goal to foster understanding, appreciation, and respect for law enforcement through demystification of uniforms, methods, and equipment. The museum brings people up close to policing a profession often seen only through the eyes of television or from a distance. The museum gives people an opportunity to see the dramatic evolution of over 185 years of professional policing in America and around the world.

IPM is handicap accessible, child friendly, and provides visitors of all ages a chance to learn about evidence collection, how a polygraph works, how fingerprints are taken, what kind of instrument us used to detect radiation after an accident, and much more. Children enjoy IPM's "Find a Bear" game and the hands-on opportunity to learn about

fingerprinting. The interactive area gives visitors a chance to try on a hat, helmet, ballistic vest, and the other uniform items, and even get a souvenir photo behind the original jail cell bars from Oregon's Rocky Butte Jail.

Some feature displays are changed quarterly so there is always something new to see and learn. Past displays have featured the Royal Canadian Mounted Police and Women in Policing. Current displays include forensic odontology (dentistry) for identification of human remains, police communications, and blood-alcohol level detection.

Museum admission is free but donations are gratefully accepted. IPM has no paid employees, and all donations go to supporting and enhancing the museum. Visit us on Facebook (International Police Museum - Rockaway Beach, OR - USA) and the web at www.internationalpolicemuseum.org.



Photo provided by IPM

Open 10:00 to 4:30 daily; May—September Monday through Friday, October—April Entry through the Police Department lobby



Garibaldi Museum

The Garibaldi Museum features 18th century sailors' life, the story of Captain Robert Gray and his historical vessels: the Lady Washington and the Columbia Rediviva.

An antique firearms collection is also offered for the qun enthusiast.

In addition a gallery, dedicated to the history of Garibaldi, Oregon, exhibits of early life in the small fishing town through a historic photo collection, artifacts of logging, the lumber mill, salmon

trollers, commercial fishing trawlers, clam digging and the US Coast Guard.

With 8,000 square feet of space the museum displays interactive exhibits, artifacts, photo collections and videos for people of all ages.

The museum is children friendly and often offers educational games. The facility also boasts a unique gift shop.

Open weekends
March and November
April through October
Thursday – Monday
10 a.m. – 4 p.m.
Open by appointment December through
February



Tillamook Air Museum

With unique experience of Hangar B take off on an adventure through aviation history at the world renowned Naval Air Station Tillamook known as (Tillamook Air Museum). Housed in one of the nation's last remaining World War II blimp hangars, and one of the largest wooden structures in the world, the Tillamook Air Museum is an unforgettable experience for both young and old alike.

Visitors will be astounded by the museum's display of over 15 aircraft, such as the F-14 Tomcat, A-7 Corsair II, Mig-17, Aero-Space lines Mini-Guppy and many more. Experience life as

a jet pilot by climbing into the cockpit of the museum's many aircraft trainers, and find out more about aviation history in the museum's free theater.

Explore the Exhibit Hall, with rare wartime and aviation themed artifacts from WW I to the present.

And check out the new Annual Pass.
The museum is handicap accessible, visitors are welcome to drive or fly in by (private aircraft where you can land and park nearby), and there is ample daytime parking for RVs.



Photo provided by Air Museum F-14 Photo Thom Zehrfeld

Tillamook County Museums

Tillamook County Pioneer Museum

The history of Tillamook County serves as a reminder of the diverse people who have called it home. From the Tillamook Indians to Captain Gray's 1788

voyage into Tillamook Bay, this stretch of the north Oregon coast is a living memorial to those who came before. Tillamook County's rich history is preserved for all to enjoy at the Tillamook County Pioneer Museum.

Beginning with a collection of 400 items, it has now grown to include 55,000 items plus an additional 12,000 photographs. The current collection ranges from prehistoric specimens to modern day.

The mission of the Pioneer Museum is the preservation and interpretation of the north Oregon coast's cultural heritage and to fostering appreciation, understanding and respect of the north Oregon coast's environment.

The Tillamook County Pioneer Museum Library contains well over 3,000 volumes. About 20 percent of the research collection is devoted to genealogy including oral histories and cemeteries in Tillamook County, up to 1980, including maps of the plots. There is also a large amount of information in our Family Files. These files serve to keep

track of family origins and relationships to Tillamook County. They also help to honor the memory of our ancestors. Tillamook County family historians

are encouraged to share copies of their family histories with the Tillamook County Pioneer Museum for inclusion in individual Family Files. The library also includes miscellaneous yearbooks from Tillamook County high schools beginning in 1908 as well as newspapers on microfilm dating back to 1888. Research requests require an appointment.

Research requests require an appointment with Ruby. Please call

her at 503-842-4553 or email ruby@tcpm.org.

Tillamook County Pioneer Museum 2106 Second Street, Tillamook, Oregon 97141

Phone: 503-842-4553 Email: ruby@tcpm.org Website: tcpm.org

Open

Tuesday—Sunday from 10 a.m. to 4 p.m., closed Mondays and major holidays.



Photos by Katherine Mace

Latimer Quilt and Textile Center



Motor Marketing Most

The Latimer Quilt and Textile Center offers exhibits of antique and contemporary quilts, weaving and spinning demonstrations, and instruction in various textile arts. The center hosts meetings of the Oregon Coast Fiberartisans, the Ocean Breeze Rugkrafters Guild, and the Tillamook County Quilters Guild. There is a research library for on-site use, a climate controlled textile repository, and a gift shop with hand-made items, books and vintage and hand-dyed fabric

The Latimer Center's collection includes quilts from the mid-nineteenth century to the present, quilt blocks, quilt templates and fabric samples. There are also clothing, handwoven coverlets, looms, spinning wheels and other quilting and weaving textile tools and implements.

The library contains books, many rare and out of print, a quilt pattern collection, a collection of newspaper needlework clippings, and a collection of pamphlets and magazines. While quilting, handweaving and spinning are emphasized, there are also numerous works on tailoring, knitting, crocheting, tatting, embroidery of various types, basketry and



other more esoteric uses of fiber as an expressive medium. The library is for use on-site only.

Latimer Quilt and Textile Center 2105 Wilson River Loop Road Tillamook, Oregon 97141 Phone: (503) 842-8622

E-mail:

latimertextile@oregoncoast.com Website: latimerquiltandtextile.com

Manzanita



anzanita is Tillamook County's northernmost city and one of the most popular for secondhome owners. Nearly three-quarters of Manzanita's homes are owned by people who live outside the area.

The city boasts miles of quiet beaches and a well maintained public park. There is a nine-hole golf course and side streets are a pleasant mix of businesses, residences and vacation homes.

Laneda Avenue, which runs through the downtown from U.S. Route 101 to the beach, features an array of restaurants and shops catering to tourists.

The name "Manzanita" means "little apple" in Spanish. This came from the many Manzanita plants that covered the hillsides and bears fruit that looks like a little apple.

Legend has it that Spanish explorers buried treasure on nearby

1.631-foot Neahkahnie Mountain. which overlooks the city, but that was long before Manzanita was there.

The mountain extends dramatically down into the sea on the north end of Manzanita. A trail up the mountain leads to a breathtaking panoramic view of the northern Oregon coast and the Pacific Ocean.

Manzanita is sandwiched between two beautiful state parks - Oswald West State Park to the north and Nehalem Bay State Park on the south.

Nehalem Bay State Park is on the south end of town and

is the larger of the two. The park extends to the tip of the spit enclosing Nehalem Bay and features large RV campgrounds, yurts, a horse camp with corrals, air strip with fly-in camping, and a hiker-biker camp.

INFORMATION

Population:

598

Elevation:

31 feet

ZIP Code:

97130

City Hall:

543 Laneda Ave. P.O. Box 129 Manzanita, OR 97130 (503) 368-5343 www.ci.manzanita.or.us

City Manager:

Cynthia Alamillo

City Council:

Mayor Mike Scott, Linda Kozlowski, Hans Tonjes, Thomas Aschenbrener, Steve Nuttall Meets: 1st Wednesday after 1st Monday, 7 p.m., City Hall

Planning Commission:

Chair: Karen Reddick-Yurka, Lee Hiltenbrand, Burton Went, Phil Mannan, Colleen Everroad, John Nanson, Steven Bloom Meets: 3rd Monday, 4 p.m., City Hall

Public Safety Department: (police and emergency management services)

Chief: Erik Harth 165 S. 5th St., Manzanita (503) 368-7229

Nehalem Bay Fire and Rescue District Fire Chief: Chris Beswick 36375 Highway 101 N. Nehalem, OR 97131 (503) 368-7590 nehalembayfirerescue.org

Public Works:

P.O. Box 129/1090 Oak St. Manzanita, Oregon 97130 **Director:** Dan Weitzel (503) 368-5347 (503) 815-1911



Library Branch:

571 Laneda Ave., Manzanita

(503) 368-6665

Library Hours: Mon, Wed., Fri. noon to 5 p.m., Tues., Thurs. noon to 8 p.m., Sat. 10 a.m. to 3 p.m.



Post Office:

370 Laneda Ave. Manzanita, OR 97130 (503) 368-6110

Schools:

Neah-Kah-Nie School District No. 56 504 N. Third Avenue

P.O. Box 28 Rockaway Beach, OR 97136 (503) 355-2222

Fire Mountain School

6505 Elk Flat Road, Arch Cape, OR 97102, (503) 436-2610 firemountainschool.org



Nehalem Bay Wastewater Agency

35755 7th Street P.O. Box 219 Nehalem, OR 97131 Office: (503) 368-5125 Treatment Plant and for after hours emergencies: (503) 368-5000

Fantastic Beach Homes



Committed to Excellence

SUNSET VACATION RENTALS

Whether you need a quiet getaway, family-style beach home or an executive retreat, experience a relaxed, yet refined, beach get-a-way in Manzanita or Rockaway Beach. - RESERVATIONS -

www.ssvr.com • info@ssvr.com 1-800-883-7784 • (503) 368-7969



Ocean Inn "rain or shine".

Staying with us at Ocean Inn is an experience you won't forget. You will want to return again and again.

32 Laneda Ave, Manzanita, Oregon 97130

503-368-7701 • http://www.oceaninnatmanzanita.com/



Manzanita, Oregon pauseful.com 503.457.1092 **RTI Nehalem**

Serving the North Coast with Telecom, Cellular, Internet, Phone and Long **Distance**

Call us for all your telecom needs. We now offer stand alone DSL!



Call 503.350.5036



Nehalem



Photo by Katherine Mace

Nehalem, incorporated in 1899, was named for an Indian tribe. It sits on the bank of a river by the same name. The Nehalem were a Salish tribe, who formerly lived on the Nehalem River.

The Nehalem River flows in all four of the northwest counties of Oregon and cuts completely through the Coast Range. The first bold point extending to the sea north of Nehalem Bay is Neahkahnie Mountain.

The Nehalem post office was established in 1871, with Samuel Corwin as first postmaster. When John M. Alley was postmaster in 1884, the name was changed to Onion Peak. By this time the office was some miles north up the valley of North Fork Nehalem River and it was named for the nearby mountain, Onion Peak. A new post office with the name Nehalem was established in 1884 at or near the present community.

Mohler, located a few miles south of Nehalem, made its appearance as "Balm" when that post office was established in 1897. In 1911, the name was changed to Mohler. The change is said to have been made at the request of E. E. Lytle, who built the Pacific Railway and Navigation Company line

Nehalem Bay
Winery
Having fun since 1974!
Open daily 9-6
Wine Tasting & Sales
Special Events • Family Friendly
Facility Rentals (Weddings, etc)
Find out more about us at nehalembaywinery.com
We ship: call (503) 368-WINE
or email your order to nbwines@hotmail.com
Located between Nehalem and Wheeler just one mile off
Highway 101 at 34965 Highway 53, Nehalem OR 97131

into that part of Tillamook County. The station and post office were named in compliment to A. L. Mohler, a prominent railroad official and one-time president of the Union Pacific.

Nehalem merchants and residents have worked hard in recent years to create a tourist-friendly downtown featuring gift shops and restaurants. In addition, access to the river is available at several waterfront parks. Boating and fishing are popular attractions to the area.

RV & Tent Sites

Community Shelter

INFORMATION

Population: 271

Elevation: 8 feet

City Hall:

35900 8th St., Nehalem, OR 97131

(503) 368-5627 ci.nehalem.or.us

City Manager:

Dale Shafer

City Council:

Mayor: Bill Dillard Jr., James Welsh, Hillary Howell, Stacy Jacobsen, Phil Chick **Meets:** 2nd Monday, 6 p.m., City Hall

Planning Commission:

Chair: Janet Lease, Julie Chick, Mary Jo Anderson, Lance Stockton Meets: 4th Wednesday, 7:30 p.m., City Hall Public Works

Superintendent: Don Davidson (503) 368-5155 (503) 801-0955

Police Department:

(Water Emergencies Only)

Tillamook County Sheriff's Office (503) 842-2561

Fire:

Nehalem Bay Fire and Rescue Fire Chief: Perry Sherbaugh 36375 Highway 101 N. Nehalem, 0R 97131 (503) 368-7590

nehalembayfirerescue.org

Schools:

Neah-Kah-Nie School District No. 56

P.O. Box 28/504 N. Third Avenue Rockaway Beach, OR 97136

(503) 355-2222

Post Office:
12810 H Street, Nehalem, OR

(503) 368-6109

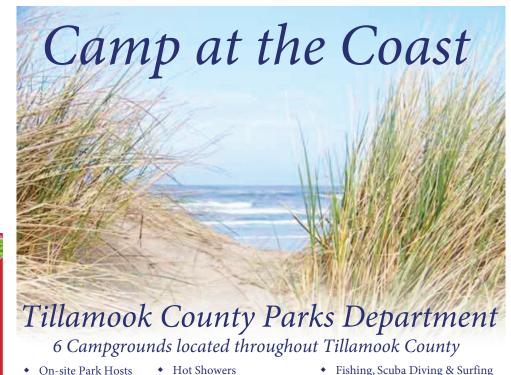
Nehalem Bay Wastewater Agency

35755 7th Street P.O. Box 219 Nehalem, OR 97131 Office: (503) 368-5125 Treatment Plant and for after hours emergencies: (503) 368-5000

Hiking, Biking & Playgrounds

Bird Watching & View Points

Relax in Beautiful Natural Areas




Open Year-Round ◆ (503)322-3522 ◆ parks@co.tillamook.or.us

http://reservations.co.tillamook.or.us

Beach & River Access

Nearby Boat Launches

Close to Local Attractions



Population: 414

Elevation: 18 feet

ZIP Code: 97147

City Hall:

City of Wheeler

P.O. Box 177/775 Nehalem Blvd., Wheeler, OR 97147 (503) 368-5767 ci.wheeler.or.us Open 8 a.m. to 4:30 p.m., Monday through Friday

City Manager:

Juliet Hyams citymgrwheeler@nehalemtel.net

City Council:

Mayor Stevie S. Burden Council: Heidi Stacks, Dave Bell, Jim King, Dawn Sea Kahrs D.C., Jay Verbug Meets: Third Tuesday, 7 p.m. at City Hall

Planning Commission:

President: Mike Anderson (chair). Phil Ordway, Doug Proctor, Chantelle Hylton, Clif Kemp Meets: First Thursday, 7 p.m., at the Nehalem Bay Health District Conference Center

Public Works:

Public Works Director:

John Lewis (503) 368-4283

Police:

Manzanita Police Dept. 503-368-7229

Fire:

Nehalem Bay Fire and Rescue

36375 Highway 101 N. Nehalem, OR 97131 (503) 368-7590 nehalembayfirerescue.org



Medical:

Rinehart Clinic 230 Rowe Street

Wheeler OR 97147 1-800-368-5182



Post Office: 500 Nehalem Blvd. Wheeler, OR 97147 503-368-5073

PO Rox 516

Community: **Wheeler Business** Association

Wheeler, OR 97147 503-368-2669



Schools:

Neah-Kah-Nie School District No. 56 PO Box 28 /

504 N. Third Avenue Rockaway Beach, OR 97136 (503) 355-2222



Nehalem Bay Wastewater Agency

35755 7th Street PO Rox 219

Nehalem, OR 97131 Office: (503) 368-5125 Treatment Plant and for after hours emergencies: (503) 368-5000



Wheeler is an incorporated city with a population of 414 people as of the 2010 Census. The heart of the town is located along U.S. Route 101, and the homes are situated along the hills that give a near stadium seating effect for an amazing view onto Nehalem Bav.

The town was named for C.H. Wheeler, who founded the Wheeler Lumber Company in the community in 1910. It was incorporated in 1913. The community prospered in its early years because of its location along the railroad line that ran from the city of Tillamook into the Willamette Valley.

During the 1970s, the economy suffered as a number of businesses along the once-bustling waterfront closed, leaving empty storefronts along the bay.

But the 1990s saw a renaissance in Wheeler with the formation of the

Wheeler Business Association and the coming together of merchants and residents who worked to reinvent the town, organizing events aimed at attracting visitors.

Today, a variety of shops and restaurants line U.S. Route 101 and adjoining side streets. A cluster of antique stores invite visitors to stop in downtown, and the Old Wheeler Hotel — with rumors of ghost hauntings - attracts those looking for either a thrill or a quaint stay in a period decorated inn.


There's also a waterfront park, boat launch and marina to attract water enthusiasts. Fishing and crabbing are popular in the area.

Wheeler is also home to the Rinehart Clinic, founded in 1914 by Dr. Harvey Rinehart. The nonprofit medical clinic is today run by the third generation of Rineharts. Family, Dr. Harry Rinehart.





Rockaway Beach



INFORMATION

Population: 1,312

Elevation: 17 feet

ZIP Code: 97136

276 Highway 101 S., PO Box 5 Rockaway Beach, OR 97136 (503) 355-2291 rockawaybeachor.us

City Manager: Terri Michel rockawaybeachor.us

Mayor: Sue Wilson Council: Nathan Beeman. Kristine Hayes, Terry Walhood, James Doyle, Tom Martine Meets: 2nd Wednesday, 6 p.m. in City Hall

Janet McIntire, President, Greg Baumgart, Pat Olson, Mary McGinnis, Penny Cheek, Scott Daugherty Brian Halverson

Meets: 4th Tuesday, 6 p.m. in City Hall

Tillamook County

Community

City Hall, First Floor

Beach, OR 97136

(503) 355-2700

TTY: 800-735-2900

276 S Hwy 101, Rockaway

Health Center

Public Works:

Public Works Director: Luke Shepard 410 S Third St Rockaway Beach, OR 97136 (503) 355-2982 After hours (503) 815-1911

Police Department:

Police Chief: Charlie Stewart 220 Highway 101 N. Rockaway Beach, OR 97136 (503) 355-2252

Rockaway Beach Volunteer Fire Department Fire Chief: Todd Hesse

Saturday, 10 a.m. to 3 p.m.

276 Highway 101 S. (503) 355-2978

(503) 355-2665





Rockaway Beach Chamber of Commerce www.rockawaybeach.net

Neah-Kah-Nie Schoo District No. 56 P.O. Box 28 / 504 N. Third Avenue

Rockaway Beach, OR 97136 (503) 355-2222



(503) 355-2291 City of Rockaway Beach P.O. Box 5, 276 Hwy 101 S. Rockaway Beach, OR 97136

www.tillamookchc.org Rockaway

Beach Branch 120 N. Coral, Rockaway Beach Monday-Friday, noon to 5 p.m.

ockaway Beach, with a population just more than 1,300 people, is the second-largest city in

That relatively large population is due in part to a building boom, including a trend toward condominium development, and a thriving tourism industry.

Tillamook County.

Since the turn of the 20th century, Rockaway Beach has been a destination for vacationers who love to be by the Pacific Ocean. That trend now includes waves of second-home buyers who are spurring the construction of single-family and multi-family developments and the repurposing of hotels into condominiums.

The attraction is the city's seven miles of beaches and land prices that have trended slightly lower than other

beach areas around the county.

While the downtown area of Rockaway Beach is close to sea-level, many large and beautiful homes have been built along the bluffs overlooking the water.

Before Tillamook Bay's jetties were built in the early 1900s, there was a wide sandy beach all the way from Garibaldi to Nehalem Bay. This beach served as the only access to what is now Rockaway Beach - then known as "Garibaldi Beaches."

About 1910, the Pacific Railway and Navigation line began to run trains into Tillamook County. The railroad was a vital factor in the development of Rockaway Beach.

Rockaway Beach was connected by rail to Portland in 1912. The Ocean Crest apartments were built in Rockaway that year to house railway workers. The area became a summer tourist destination. Visitors from Portland began to spend summers in the area.





Group Tours Interactive **Exhibits Gift Shop** Hey, kids! Come find the **Bear Facts!**

www.international museum.org

on-Fri: Oct-Api


503-457-6056











he unincorporated Barview, Watseco and Twin Rocks areas lie 10 miles northwest" of the city of Tillamook, just north of Tillamook Bay.

Barview is where Tillamook Bay meets the Pacific Ocean, and is the site of the county's largest park, Barview Jetty County Park.

The Oregon Coast Scenic Railroad winds through the area, although there are no passenger stops.

As outlined in Tillamook County's community plan, the area encompasses about 250 acres. It is primarily residential, but also has a small industrial district and two large

Fish the great Pacific with us! Siggi-G Ocean Charters, Inc. Located at the Port of Garibaldi www.siggig.com

BOTTOM FISH • CRAB • HALIBUT • SALMON

503-322-3285

church camps: Camp Magruder and Friends Camp.

Much of Twin Rocks is now part of the City of Rockaway Beach Urban Growth Boundary.

The region is served by the Tillamook County Sheriff's Office and is part of the 911 emergency dispatch system.

Barview



INFORMATION

Population: Barview + Garibaldi 779

Elevation: 50 feet

ZIP Code: 97136 (Rockaway) **Tillamook County** Department of Community **Development:**

Building Division (503) 842-3407

Planning Division (503) 842-3408

Septic Systems Division (503) 842-3409

Garibaldi Fire Department Chief: Jim Rhyce P.O. Box 675/107 Sixth St. Garibaldi, OR 97118



Watseco-Barview Water District

P.O. Box 295 18005 U.S. 101 N. Rockaway Beach, OR 97136 (503) 355-3311

Water:

Meets: 2nd Wednesday, 1:30 p.m., at the Twin Rocks Sanitary District office



Sewer: **Twin Rocks Sanitary District**

P.O. Box 69 Rockaway Beach. OR 97136 (503) 355-2732 Meets: 2nd Thursday,

9 a.m., at office

Garbage: **R Sanitary Service** PO Rox 198 Garibaldi, OR 97118

(503) 355-2522



Schools: Neah-Kah-Nie School District No. 56

P.O. Box 28/504 N. Third Ave. Rockaway Beach, OR 97136 (503) 355-2222







309 Third Street Garibaldi OR 503-322-3626


3 Blocks East of Hwy 101

SUNDAY SERVICE **COMMUNION** CHILDREN'S MINISTRY 10:30 AM

Friendly • Informal Contemporary Music Bible Message



Garibaldi



Giuseppe Garibaldi, the Italian statesman, was a fisherman and a merchant sailor. So it wasn't a stretch back in 1879 when Postmaster Daniel B. Bayley named the town where pioneers had built seafood processing plants after him.

The site of a fishing and whaling village for the Tillamook Indians, Garibaldi's harbor had been charted by explorers like Drake, Meares, Cook and Vancouver.

Modern-day Garibaldi is an active fishing port that has some of the best fishing, crabbing and clamming on the Oregon coast. The population was 779 at the 2010 census.

The Port of Garibaldi's marina provides moorage for more than 300 vessels, including commercial and charter operators. Garibaldi is also home to the U.S. Coast Guard Tillamook Bay Station and the headquarters of the Tillamook Bay National Estuary Project.

The Port of Garibaldi is the closest seaport to Portland, and was established in 1910. Port property also houses an RV park, restaurants, fishing charters, shrimp, crab and fish processing facilities, a lumber mill and recreational businesses. The Port of Garibaldi contributes about \$10 million a year to Tillamook

County's economy.

Port property also features the Lion's Club Lumbermen's Park and antique train display. A walking path in the port area is a popular draw for local residents as well as visitors.

The Garibaldi Tourism Commission was formed by the City Council in September 2010 to address the need of promoting tourism in Garibaldi. The commission's vision is of "establishing Garibaldi as the over-night anchor point for exploring Oregon's authentic fishing village, as well as the attractions and natural scenic wonders of all of Tillamook County and the North Oregon Coast."

Garibaldi has more to tout to tourists
than its proud fishing heritage. The Oregon
Coast Scenic Railroad, a nonprofit dedicated
to preserving portions of the old Tillamook County rail
line, is based in Garibaldi. Tourists can ride its historic
steam engines, and special dinner and holiday trains
are offered throughout the year.

The Garibaldi Museum, located at 112 Garibaldi Ave., is dedicated to telling the story of Capt. Robert Gray, who entered Tillamook Bay on Aug. 14, 1788. It

INFORMATION

Population:

Garibaldi + Barview 779

Elevation:

10 feet

ZIP Code: 97118

Area:

1.36 square miles

City Hall:

107 6th St. P.O. Box 708 Garibaldi, OR 97118 (503) 322-3327 ci.garibaldi.or.us

City Manager:Geoff Wullschlager

Public Works:

Public Works director:

(503) 322-0217

Schools:

Neah-Kah-Nie School District

No. 56 P.O. Box 28/504 N. Third Avenue Rockaway Beach, OR 97136 (503) 355-2222

Library: 107 Sixth St.

(City Hall) Garibaldi (503) 322-2100 **Library Hours:**

Mon.-Fri. noon to 5 p.m. Sat 10 a.m. to 3 p.m.

Photo by Lois Bezieff

City Council:

Mayor Judy Riggs, Council President Marlene Westerfield, Melissa Elmore, Paul Daniels, Tim Hall

Meets: 3rd Monday, 7 p.m., City Hall

Planning Commission:

Chair:

Interim Chair Nathan Findling, Karna Inman, Judith Parker, Roger Cooper, James Buker **Meets:** 4th Monday, 6:30 p.m., City Hall

Police Department:

Tillamook County Sheriff's Office (503) 842-2561

Fire:

Garibaldi Fire Department

Chief: Jim Rhyce (503) 322-3635


> Post Office: 511 Acacia Ave. Garibaldi, OR 97118 (503) 322-3675



also contains exhibits about the maritime history of the Pacific Northwest.

Garibaldi is part of the Neah-Kah-Nie School District and home of Garibaldi Grade School, serving students up to fifth grade.

As of the 2010 Census, Garibaldi was home to 779 people, 384 households, and 222 families residing in the city. The median age in the city was 55.1 years.





Ice & Crab Bait

Home of the Blade!





Bay City



ay City, which commands a gorgeous view of Til-Dlamook Bay, has made a conscious decision to focus its planning on permanent residents, rather than part-time, second-home developments. With a population of about 1,250 residents, it's one of the larger residential communities in the county.

One of the most prominent buildings in town is the Bay City United Methodist Church, which was dedicated in 1893. The building still looks much as it did 110 years ago.

Another notable structure is the Bay City Arts Center, which is home to an array of events, classes and community

8 OZ. **PRIME RIB** DINNER **HAPPY HOUR 3-7 PM** 5 PM **FRIDAY** 5620 B St. Bay City, OR (503) 377-2895 thelandingrestaurantandlounge.com

gatherings.

One of the highlights of Bay City is Kilchis Point Reserve, roughly 200 acres along Tillamook Bay owned by the Tillamook County Pioneer Museum who holds the property in the public trust. It is a Tillamook County heritage site with an interpretive kiosk illustrating its historical importance as the site of one of the largest permanent Native American villages on the Northern Oregon Coast. The reserve also protects a unique ecosystem containing a wide variety of vegetation and wildlife. ADA accessible, the reserve features two miles of trails and Caitlin Heusser Bird Watching Station. With restrooms and picnic area, Kilchis Point Reserve is a family and dog-friendly exercise destination for hikes and cycling.

In 1851, Tillamook County's first pioneer settler, Joe Champion came to Kilchis Point. Chief Kilchis allowed him to reside in a spruce stump there while he constructed a cabin. Later on, the first ship built in Tillamook County, Morning Star, was built at Kilchis Point. It was the first ship registered in the Oregon Territory. Fitting into northwest logging history, from 1919 to 1927, Kilchis Point was the site of the

Whitney Lumber Company.

Each August Bay City's Pearl & Oyster Music Festival is held with proceeds going into the fund to develop Watt Family Park, the former site of Bay City School. Geared as a family-friendly event, the two-day festival features live music, a beer and wine garden, food and craft vendors and a community resource fair.

INFORMATION

Population: 1.466

Elevation

17 Feet

7IP Code:

97107

City Hall:

5525 B St./P.O. Box 3309 Bay City, OR 97107 (503) 377-2288

www.ci.bay-city.or.us City Manager: Terri Michel

City Recorder:

(503) 377-2288

City Council: Mayor Chris Kruebbe

President: Kathleen Baker Councilors: David McCall. Helen Wright, Melissa Rondeau,

Wendy Krostag, Gloria Wiechmann Meets: 2nd Tuesday, 6 p.m., City Hall

Police Department: Tillamook County Sheriff's

(503) 842-2561

Schools

Neah-Kah-Nie School District No. 56 504 N. Third Ave.

Rockaway Beach, OR 97136 (503) 355-2222

Planning Commission:

Commission Chair: Tom Imhoff Members: Dan Overholser. Rick Knode, Stephanie Ayhens, Pat Vining

Meets: 3rd Wednesday, 6 p.m., City Hall

Public Works: 8000 Elliott St. PO Rox 3309 Bay City, OR 97107

(503) 377-4121 8 a.m. - 4:30 p.m., Mon.-Fri. After-hours emergencies call (503) 815-1911

Public Works Director: Chance Steffey

Bay City Volunteer Fire Department:

9390 4th Street Bay City, OR 97107 Chief Darrell Griffith (503) 377-0233

City Manager: Chance Staffey

Post Office: 9220 5th Street Bay City, OR 97107 (503) 377-2595

5525 B Street, Bay City 503 377-0231

Library Hours Tues-Fri noon to 5 p.m. Sat 10 a.m. to 3 p.m.

Summer's End Celebration Friday, Aug. 21 & Bay City's
Pearl& Oyster Saturday, Aug. 22, 2020

Al Griffin Memorial Park 10 AM to 9 PM

Presented by Friends of Bay City in Bay City, Oregon "Home of the Pearl and Oyster Music Festival"

For more information contact Jody Daily, Pearl Festival Coordinator at (503) 931-9721 or email jodydesign@hotmail.com.

Music Festival **LIVE BANDS WINE & BEER GARDEN Grilled Oysters & More FOOD VENDORS • CRAFT VENDORS FAMILY ACTIVITIES**

RESOURCE FAIR AND MORE!

Tillamook



INFORMATION

Population: 4,958 Elevation: 22 feet **ZIP Code:** 97141

City Hall:

Tillamook City Hall, 210 Laurel Avenue, Tillamook, OR 97141 (503) 842-2472, tillamookor.gov

City Manager:

Paul Wyntergreen (503) 842-2472, Ext. 3460 pwyntergreen@tillamookor.gov

City Council: Mayor Suzanne Weber, Jorge Rios,

Rebekah Hopkins, Brian Reynolds, Aaron Burris, John Sandusky, Doug Henson

Meetings: First and third Mondays of each month at 7 p.m. in City Hall.

Public Works:

Director: Tim Lyda 210 Laurel Ave., Tillamook (503) 374-1826

Tillamook Police Department Police Chief Terry Wright 207 Madrona, Tillamook (503) 842-2522

Tillamook Area Chamber of Commerce: Director Justin Aufdermauer, gotillamook com

Planning Department: 503-842-3443

Planning Commission:

Jan Stewart-Wells, Chairman, Ray Jacobs, Tamra Jacobs, Ruth LaFrance, Carolyn Decker, Larry Oswald, Dustin Johnson





Post Office: 2200 First St.

Tillamook OR 97141 800-275-8777

Library: Tillamook County Library

1716 3rd St, Tillamook, OR 97141, (503) 842-4792

Schools: Tillamook School District

www.tillamook.k12.or.us Superintendent Curt Shelley Tillamook Bay

Community College President: Ross Tomlin www.tbcc.cc.or.us

Fire Chief Daron Bement 2310 Fourth St., Tillamook (503) 842-7587 tillamookfiredistrict.com



Water & Sewer: Tillamook Water Department 210 Laurel Ave. Tillamook, OR 97141, (503) 842-2343



Tillamook Regional Medical Center

1000 Third Street, Tillamook, OR 97141 (503) 842-4444

Tillamook County Community **Health Center**

801 Pacific Ave., Tillamook, OR 97141 503-842-3900 TTY: 800-528-2938 www.tillamookchc.org



2303 11th St., Tillamook, OR 97141 (503) 842-6262 Don Averill Recycling,

(503) 842-4588

Auto Facility (503) 457-6023, (503) 842-4588 Tillamook Transfer Station 1315 Ekloff Rd, Tillamook, OR 97141

Fillamook, the largest city in Tillamook County, is the area's commercial and governmental hub.

Here you will find the county courthouse and administrative center as well as the Tillamook County Fairgrounds, the Pioneer Museum, the county's main post office, library, Tillamook County Regional Medical Center and Tillamook Bay Community College.

Motels, restaurants, service shops and shopping centers line U.S. Route 101 north of the city. This is also the home of Tillamook County Creamery Association's cheese factory that draws nearly one million visitors from around the world each year. The Latimer Quilt and Textile Center is just east of U.S. 101, north of the city. Other nearby points of interest include the Cape Meares Lighthouse and Munson Creek Falls.

Over the past few years, a new Safeway supermarket and county library have opened in Tillamook's downtown core. Pelican Brewery Co. and DeGaarde Brewing have both opened breweries and tasting rooms nearby. The Tillamook



and Disability Services

Urban Renewal Agency has provided funding to restore storefronts and facades for several downtown buildings, along with funding for street repairs and sidewalks along Third Street.








503-842-2272 www.tillamookfair.com



Oceanside



ocated nine miles west of Tillamook, unincorporated Oceanside covers approximately 372 acres and counts among its residents artists, craftsmen, writers and musicians. The community had a population of 361 as of the 2010 Census.

Because of the beauty of the area, Oceanside and neighboring Netarts have witnessed steady residential growth in recent years. The local sanitary sewer district just completed a major building project to replace aging equipment and expand capacity to meet future needs.

The town is home to a beachfront restaurant, storage facilities, a coffee shop, a tavern, motels and bed and breakfast establishments.

Most of what is now Oceanside belonged to the Maxwell family, who farmed the land until 1921, when they sold 330 acres to the Rosenberg brothers. The Rosenbergs set out to establish a town, dividing the tract into small lots for cabins and tents. Then came roads, a dance hall, a skating rink, a general store, a cafe and a tavern.

INFORMATION

Population: 338

Elevation: 120-160 feet

ZIP Code: 97134

Fire:

Netarts-Oceanside Fire Protection District

Fire Chief: Tim Carpenter 1235 5th St. Loop W. Netarts, OR 97143 (503) 842-5900

netartsoceansidefire.org Meets: 2nd Monday, 6 p.m., at Netarts Fire Hall

Tillamook County Department of Community Development:

Building Division (503) 842-3407 Planning Division (503) 842-3408

Septic Systems Division (503) 842-3409

` '

Oceanside Water District 2270 Cape Meares Loop Tillamook, OR 97141 (503) 842-6462



Sewer:

Netarts-Oceanside Sanitary District

1755 Cape Meares Loop Rd. W. Tillamook, OR 97141 (503) 842-8231, n-o-s-d.com

Garbage:

Oceanside Sanitary

(owned by Zwald Industrial Services) P.O. Box 282, Oceanside, OR 97134 (503) 842-2282



Community Involvement:
Oceanside Community Club

1550 Pacific Avenue

Oceanside, Oregon 97134 (503) 369-3160

(503) 369-3160 info@oceansidehall.com



Schools:

Tillamook School District

2510 First Street Tillamook, OR 97141 (503) 842-4414 tillamook.k12.or.us



Post Office:

1540 Pacific Ave., Oceanside, OR 97134 503-842-9478

Rental cottages and private homes soon followed.

In the 1950s, building proceeded up the hillsides. The 1960s saw tracts built next to the town, which are now neighborhoods known as Camelot, Terrasea, Avalon and Avalon heights. During the past 20 years, Ocean Pines and The Capes were developed.

Downtown Oceanside has a fullservice post office, a fire station and a community center that is used for a variety of events.



Donnell

Response in the property of events.

NATIONAL RESOCIATION of REALTORS'

Macy O'Donnell Real Estate <u>Broker</u>

BUYING OR SELLING in Tillamook County? GIVE ME A CALL!



Cell: 503-812-7669 macy@robtrost.com

www.RobTrost.com

• 4785 Netarts Hwy W., Tillamook, OR 97141 • 503-842-9090



More than half the homes in Oceanside are second homes. In 1998, community volunteers met to draft an Oceanside Community Plan. The group developed the following mission statement: "Oceanside's ideal is to safeguard our natural resources and preserve those elements of our community that enrich the spirit and quality of life for those living and visiting here."

The group placed high value on such community assets as scenic ocean and bay vistas, abundant vegetation and wildlife and serenity and privacy. They specified that future development in the area should strive to preserve the "rustic coastal village atmosphere," the natural resources and the beauty of Oceanside for the benefit of residents, visitors and future generations.

The area features Three Arch Rocks National Wildlife Refuge, Cape Meares State Scenic Viewpoint and the Cape Meares Lighthouse.

Photo by Rick Lofton -EFFECTS Photo by Cody Mann

Netarts



nce a sleepy, all but undiscovered unin-Corporated corner of Tillamook County, Netarts has stepped into the spotlight in the past few years as its ocean views have drawn secondhome buyers and residential builders. Netarts - population 744 as of the 2010 Census - is an unincorporated community, but it does boast its own fire department, water district, several restaurants and bars, and an active community center.

It remains one of the most affordable sites for ocean view property in the north Oregon Coast.

Netarts was first settled in the 1850s, but it didn't catch on with visitors until just after the turn of the 20th century, when "Happy Camp" was built as a summer retreat for families from the Willamette Valley.

Though the camp was more primitive than some coastal destinations, it developed a dedicated following. The descendants of many of those early vacationers still come to Netarts to enjoy its quiet atmosphere and beautiful location on Netarts Bay.

The community in recent years has undergone a residential building boom and now boasts a strong mix of permanent and part-time residents. The Netarts Community Club facility was donated to the club in 1941. The approximately 700-square-foot facility is available to rent and is used for public meetings and events.

Netarts Bay - protected from the

Pacific Ocean by Netarts Sand Spit - is a popular recreation site. Its boat landing offers access to fishing, clamming, crabbing and scuba diving. Netarts Bay is famous for its sand dollars and its oysters.





Celebrating 20 Years!

Happy Camp Hideaway

Vacation Resort

"...so close to the wild **Pacific Ocean** that you can reach out the window and grab a fistful of sea gull feathers..." The Oregonian

Call (503) 842-5953 for availability or email happycampnetarts@aol.com 🖫 www.happycamphideaway.com 825 Happy Camp Rd., Netarts, OR

INFORMATION

Population: 958

Elevation: 60 feet

ZIP Code: 97143

Tillamook County Department of Community Development:

Building Division (503) 842-3407

Planning Division (503) 842-3408

Septic Systems Division (503) 842-3409



Netarts Water District 4970 Crab Ave. W. Netarts, OR 97143

(503) 842-9405 Meets: 4th Tuesday, 7 p.m., at water district office



Netarts-Oceanside **Sanitary District**

1755 Cape Meares Loop Rd. W. Tillamook, OR 97141 (503) 842-8231, n-o-s-d.com

Meets: 3rd Thursday, 6:30 p.m., alternating between Oceanside Community Club and **Netarts Community Club**

Netarts-Oceanside **Fire Protection District** Fire Chief: Tim Carpenter 1235 5th St. Loop W. Netarts, OR 97143 (503) 842-5900 netartsoceansidefire.org Meets: 2nd Monday, 6 p.m., at Fire Hall



Photo by Cody Mann

Garbage: **City Sanitary Service** (503) 842-6262


citysanitaryservice.com



Community Involvement: Netarts Community Club

P.O. Box 12, Netarts, OR 97143 503-842-4652

Post Office: 1355 Phelps St. Netarts, OR 97143 503-842-6973



n the late 1800s, Beaver, on an inland stretch of U.S.Route 101 just 15 miles south of Tillamook, and the neighboring community

We're just north of

Beaver, Oregon

Espresso, Bake Case,

Regional Wines

& Craft Brews,

Specialty Gifts,

Clothing Boutique

and Catering.

Try our popular

homemade

Drop by and

pick up or call in

for specials.

(503) 398-5411

ake & Bake Pizza!

of Blaine, six miles up the Nestucca River, were thriving communities that boasted as many as six sawmills.

Beaver in those days was home to a school, churches, grocery stores, general stores, a hotel, blacksmith shop, feed store, taverns and the Beaver Creamery Association cheese factory. Its first postmaster was appointed in August 1889.

As of the 2010 Census, the unincorporated community of Beaver had an estimated 122 residents.

The sawmills and the cheese factory no longer exist and some of the businesses have disappeared as well. But Beaver still boasts a gun shop, service stations and a number of other businesses, and an active community church. (Blaine, meanwhile, still has a community church and fire station.)

Beaver was the site of the Nestucca Valley Middle School until 2009, when the Nestucca Valley School District's school board voted to close the school and have students attend a combined Junior-Senior High School in Cloverdale.

The region's Upper Nestucca River Road is a nationally designated Scenic Back Roads Byway, connecting Beaver to the community of Carlton and the wine country of the Willamette Valley.

As for the beaver -- the town's namesake -- Jim Fox, former owner of the grocery and a lifelong Beaverite, says there are plenty of beaver. With no natural predators and no market for the pelts, the population is increasing -- and they're causing erosion problems by burrowing and damming.

Beaver Firearms and Grocery is also open everyday for food and your outdoor needs. Beaver also has a gas station and convenience store. A couple of miles north of Beaver sits Bear Creek Artichokes, they offer local produce, artichoke dips, james, sandwiches, soups and unique gifts. A few mile north of Beaver, is a very accessible hike to Munson Falls. The hike is about a quarter of a mile from the parking lot, and the trail follow Munson Creek the entire way. This 315-foot falls is a hidden treasure in Tillamook County and the trek is easy for any hiking level.



Population: 193

Elevation: 89 feet

ZIP Code: 97108

Fire Department:

Nestucca Rural Fire District 30710 Highway 101 S. Cloverdale, OR 97112 (503) 392-3313

(NRFD's Beaver Station is at 20055 Blaine Rd., and the Blaine Station is at 32750 Upper Nestucca River Rd.)

Tillamook County Department of Community Development:

Building Division (503) 842-3407

Planning Division (503) 842-3408

Septic Systems Division (503) 842-3409



11 miles south of

Tillamook on Hwy. 101





Beaver Water District

24570 1/2 U.S. Highway 101 S. Beaver, OR 97198 (503) 398-5514



31405 U.S. 101 S., Hebo, OR 97122 (503) 392-3438



31155 Highway 101 S. Hebo, OR 97122 (503) 392-3137



Schools:

Nestucca Valley School District Superintendent:

Misty Wharton 36925 Highway 101 S.

P.O. Box 99 Cloverdale, OR 97122 (503) 392-3194 ext. 404 nestucca.k12.or.us

Hebo



ebo, at the confluence of Three Rivers and the Nestucca River and the junction of State Route 22 and U.S. Route 101, traces its origins to 1882, when the first post office was established.

At that time, the town boasted two hotels, a restaurant, a tavern, a cheese factory, Hornschuck's Alder Mill, a mercantile, a school, a dance hall and even its own newspaper.

Hebo today

remains an unincorporated community, with a population of 231 at the 2010 Census. The town is located northeast of Pacific City, roughly five miles (as the crow flies) from the ocean.

Hebo still has a number of businesses and is home to a district office of the U.S. Forest Service and the Oregon Department of Fish and Wildlife Cedar Creek Fish Hatchery. Four and a half miles away from the community is Lake Hebo. Located on Forest Service Road 14, to reach the small lake, take Hwy. 101 to Hwy. 22. Travel 1/4 mile on Hwy. 22 to Forest Service 14.

Travel east 4.5 miles on Forest Service Road 14 to the entrance of the Hebo Lake Camp-ground.

No one knows exactly how Hebo got its name. According to one legend,

mountaineers hiking from the Willamette Valley past 3,160-foot Mt. Hebo said it looked as though the mountain had been "heaved up." Another story is that sailors traveling up the Nestucca River often called out, "heave ho," and local Indians misunderstood what they heard and gave the area the name Hebo.

INFORMATION

Population:

218

Elevation: 60-80 feet

ZIP Code:

97122 Fire:

Nestucca Rural Fire Protection District Fire Chief:

James Oeder 30710 Highway 101 S. Cloverdale, OR 97122 (503) 392-3313 joeder@nrfpd.com Tillamook County Department of Community Development:

Building Division (503) 842-3407

Planning Division (503) 842-3408

Septic Systems Division (503) 842-3409



Staff photo



Water/Sewer:

Hebo Joint Water & Sanitary Authority P.O. Box 328, Hebo, OR 97122

(503) 392-6100 **Meets:** 2nd Monday, 7 p.m., at Hebo Christian Center annex



Garbage

Nestucca Valley Sanitary Service Drawer A, Hebo, OR 97122

(503) 392-3438 nvssgarbage.com



Post Office:

31155 Highway 101 S. Hebo, OR 97122 503-392-3137



Nestucca Valley School District

Superintendent: Misty Wharton 36925 Highway 101 S. P.O. Box 99

Cloverdale, OR 97122 (503) 392-3194 ext. 404



Like all of the communities in southern Tillamook County, Cloverdale — population 250 as of the 2010 Census — is not incorporated as a city.

The name Charles Ray is central to the history of Cloverdale. The community's first post office was set up in Ray's mercantile store on July 1, 1899. Ray and his father established Cloverdale's first cheese factory and hotel. Even the name "Cloverdale" was borrowed from Ray's favorite place to visit in California.

Many of the town's wooden buildings were destroyed by fires — in 1920, 1934, and most recently in 2011 (the town's fire station was a casualty in the 2011 fire) — but some examples of the community's rich history are still standing. Among them are two historic churches, several older commercial buildings and a number of

older houses.

Highway 101 passes right through the downtown core of this quiet pastoral setting. Here you'll find a small business community with a convenience store and other shops, an antique store, fabric shop and dining establishments. A unique destination on the North Coast Food Trail, Nestucca Bay Creamery Cheese Shop is a small retailer featuring Handmade Farmstead Cheese which is crafted with milk from cows pastured on a fifth generation Nestucca Valley dairy farm dating from 1876. They offer cheese samples and also sell local honey, homemade jams, locally-sourced meat and other goodies.

Cloverdale honors its rural heritage and dairy industry each year on July 4th with the Cloverdale Festival that is sponsored by the Nestucca Valley Chamber of Commerce and Lions Club. There is a pancake breakfast at Nestucca High School and a parade led by the prettiest cow in town. The parade is followed by a classic auto show and live music, along with food and craft vendors.

INFORMATION

Population:

305

Elevation: 26 feet

Area: 156 acres

ZIP Code: 97112

Public Works:Tillamook County Department of Community Development:

Building Division (503) 842-3407

Planning Division (503) 842-3408

Septic Systems Division (503) 842-3409

Fire:

Nestucca Rural Fire District 30710 Highway 101 S Cloverdale, OR 97112

(503) 392-3313

Cloverdale Water District P.O. Box 166, 34350 U.S.

Highway 101 S. Cloverdale, OR 97112 (503) 392-3515 Meets 2nd Monday, 7 p.m., at office



Post Office: 34480 Highway 101 S. Cloverdale, OR 97122 (503) 392-3393



31405 U.S. Highway 101 S., Hebo, OR 97122 (503) 392-3438



Cloverdale Sanitary District P.O. Box 166, 34350

US Highway 101 S. Cloverdale, OR 97112 (503) 392-3117 **Meets:** 1st Wednesday,

Meets: 1st Wednesday 7 p.m., at Office



Schools: Nestucca Valley School District Superintendent:

Misty Wharton 36925 Highway 101 S. P.O. Box 99 Cloverdale, OR 97122 (503) 392-3194 ext. 404



Tillamook County Community Health

Center, South County Clinic 34335 South Hwy 101

(South State of State



Community Involvement: Nestucca Valley

Nestucca Valley Lions Hall

P.O. Box 177/ Parkway Drive Cloverdale, OR 97112 (503) 965-6570



here are only a few oceanfront communities on the Oregon Coast that aren't located directly on heavily traveled U.S. 101, and Pacific City – with a population of about 1,000 – is one of them. The highway travels inland several miles, skirting Tillamook Bay and bypassing several quaint communities along the Three Capes Scenic Loop. Pacific City sits at the very south end of that loop, about three miles from U.S. Route 101.

Pacific City has a strong tourism-based economy and is famous as the home of the Pacific City Dory Fleet and the annual Dory Festival (held annually in July). Just off its spectacular oceanfront is Haystack Rock, one of three similar-shaped monoliths which punctuate the Oregon Coast.

Cape Kiwanda, the southernmost of the "Three Capes," offers stunning ocean views and an all-day sand dune adventure for those hardy enough for a steep climb in soft sand. Pacific City is also home to Robert Straub State Park and the confluence of the Big and Little Nestucca Rivers.

Though it's an unincorporated community, Pacific City offers amenities such as a post office, a branch of the Tillamook County Public Library, numerous churches, and a medium-sized supermarket. There's also a hardware store, a medical center, gas station and deli-mart, many motels, campgrounds and RV parks, restaurants, a community center (with weekly Bingo games), a brewpub, a wine shop, real estate agencies and many shops.

The community is served by the 1,875-foot-long Pacific City State Airport, owned and maintained by Oregon Department of Aviation. Tillamook County Transportation District has two bus stops in Pacific City, offering bus service to Tillamook.

As of the 2010 Census, there were 1,035 people and 508 households in the community. Those age 50 and older make up 60 percent of the population of Pacific City.

Much of what is Pacific City was originally a dairy farm. Hunting, trapping and fishing, clamming, and mink farming provided other turn-of-the-century means of income.

Sport and commercial salmon fishing always played a significant role. Fishing in the ocean began with 20-foot dory boats rowed out through the surf at Cape Kiwanda. The dory fleet boomed to 600 boats in the 1960s with the community employing five boat builders.

The nearby community of Woods developed before Pacific City, offering a general store, drug store, Rebekah Lodge, sawmill, cabinet shop, photography gallery, postmaster and two weekly newspapers.

Pacific City was originally called Ocean Park and was homesteaded by Thomas Malaney, who platted the town in 1883 along the south bank of the river directly across from Woods. Malaney's family sold a number of lots, but before anyone could build, a flood covered the area in 1894. The flood resulted in moving the town to higher ground just down the river. Pacific City became a thriving town, hosting celebrities, wrestling matches, rodeos, dances, ball games, barnstorming exhibitions and clam and salmon bakes. It was also the site of the renowned "Brooten Baths," a spa where, for the first quarter of the 20th century, thousands came seeking relief from their illnesses using kelp baths. From 1880 to 1926, the Pacific City area equaled or exceeded many other coastal centers in population.


Some of these visitors decided to settle permanently in the secluded coastal town, building rows of cottages along the river front and along the town's four unpaved streets. A hand-operated ferry at Woods that carried automobiles and passengers and a boat ferry in Pacific City were the only way across the river before 1916 when a foot bridge was built. Two other bridges followed, including a drawbridge for masted ships. A cannery operated at the mouth of the river.

In 1950, the airport was dedicated, dune grass was planted to stabilize the sand dunes along the shoreline, and a rock road was built to Cape Kiwanda. The first Dory Derby was held in 1959 and continues every summer to this day.

In 1973, Barney McPhillips offered all of Cape Kiwanda and the land along McPhillips Drive for sale. The McPhillips family had owned the Cape and uplands for 100 years. The State Parks Division refused to purchase the Cape because of hazards to hikers, but an appropriation from the legislature and pressure from Governor McCall forced a compromise, deeding the Cape proper to the public. In 1980, an area was sold to Thousand

Today, Pacific City is still famous as the home of the Dory Fleet and the annual Dory Days Festival, Just to the north of Pacific City is the U.S. Forest Service's Sandlake Recreation Area, a popular destination for off-roading.

Pacific City



INFORMATION

Population:

963

Flevation: 18 feet

ZIP Code: 97135

Public Works:

Tillamook County Department of Community Development:

Building Division (503) 842-3407

Planning Division (503) 842-3408

Septic Systems Division (503) 842-3409

Nestucca Rural Fire District 30710 Highway 101 S

Cloverdale, OR 97112 (503) 392-3313 nrfpd.com

Library: South Tillamook Co.



(503) 965-6163

Library Hours: Mon, Thur, Fri noon to 5 p.m.; Tues, Wed noon to 8 p.m.; Sat 10 a.m. to 3 p.m



Medical: **Bayshore Family** Medicine

38505 Brooten Road. Pacific City, OR 97135 (503) 965-6555



Nestucca Valley Sanitary Service

Hebo, OR 97122 (503) 392-3438

Pacific City Transfer Station and Recycle Center

38255 Brooted Rd., Pacific City 97135 (503) 965-6898/(503)815-3975



Post Office: 35230 Brooten Road Pacific City, OR 97135

(503) 965-6293



34005 Cape Kiwanda Pacific City, OR 97135 (503) 965-6636



1115 Pacific Avenue Tillamook, OR 97141 (503) 842-2535, tpud.org



Cable TV, Internet and Phone:

Charter

Communications 2800 SE Hwy 101 Lincoln City, OR 97367 (888) 438-2427

Century Link

934 NE Hwy 101 Lincoln City, OR 97367 (541) 996-6945 Website: centurylink.com



Nestucca Valley Chamber of Commerce

P.O. Box 75, Cloverdale, OR 97112 pcnvchamber.org (503) 392-4340


Kiawanda Community

P.O. Box 1111, Pacific City Oregon 97135 (503) 965-7900

Schools:

Nestucca Valley School District

36925 Hwy. 101 S. Cloverdale, OR 97112 (503) 392-4892



Neskowin



Photos by Brad Mosher

Neskowin, with an estimated population of 134 in the 2010 Census, is an unincorporated community at the south end of Tillamook County that, because of its geographical isolation, grew quite slowly from the time it was platted in 1910 until U.S. Route 101 was cut over Cascade Head in the 1960s.

Many small beach cottages survive from that era; Neskowin enjoys a serenity and intimacy found in few other

Proposal Rock, at the mouth of Neskowin Creek, may be the most treasured of Neskowin's natural features. It is said that Sarah Page, who, with her husband, Henry, homesteaded the surrounding land, named it Proposal Rock because her daughter, Della, was engaged there.

A local mystery is the submerged forest of stumps on the beach south of Neskowin Creek. The stumps are visible only when the sands have washed out and tide is low. Radiocarbon dating indicates they are nearly 2,000 years old.

Neskowin Creek originally was called Slab Creek, because a ship had wrecked at the site and lost a large cargo of lumber in the surf.

The Page family settled on Neskowin Creek in the 1880s. When Sarah Page became postmaster in 1887, she named the

John and Leona Hellenbrand arrived by horseback in 1876, bringing with them 15 or 20 head of cattle. Their homestead was large and stretched well north of present-day Neskowin. By the turn of the century, the Hellenbrands were operating a store

and post office.

The Page property was popular with campers from the Willamette Valley and eventually was purchased by James Walton of First National Bank of Tillamook. Walton acquired additional Neskowin properties and in 1909, the Neskowin Subdivision was surveyed. A plat of the town was filed in Tillamook County on April 9, 1910.

Although there were sawmills on Hawk Creek, Slab Creek and the Hellenbrand farm, the principal economy of the Neskowin area was dairy farming. Dairy farmer Harold Schlicting, who owned 160 acres across the highway from the village, eventually built the nine-hole Hawk Creek Golf Course. His barn became the clubhouse.

Neskowin has had two public schoolhouses. The most recent, a one-room building, functioned until 1948. Privately funded Neskowin Valley School, located on Slab Creek, was founded in 1972.

A water system was laid out in 1924 and the Neskowin Regional Water District established in 1980. The Neskowin Regional Sanitary Authority was created at approximately the

Community volunteerism dates back at least to 1922, when the Nesko Ladies Club (now Nesko Women's Club) was organized. The club began as a sewing group for needy families and provided educational and social activities for women of the entire community. Over the years, its fundraising efforts have provided fire and rescue equipment as well as food, clothing and other necessities for people in need.

> Since the 1940s, the Neskowin Community Association has organized social events, such as the Fourth of July activities and Golf Scramble, and has funded streetlights, sheriff's patrols on holiday weekends, beach cleanups, and donations to the Nestucca Fire Department for equipment and training of volunteers.

The Neskowin Chamber Music Series is a recent example of individuals working to enhance life in the community.

INFORMATION

Population: 156

Flevation: 20 feet avg.

ZIP Code: 97149

Nestucca Rural

Fire District 30710 Highway 101 S. Cloverdale, OR 97112 (503) 392-3313 (NRFPD's Neskowin Station is located at 48000

Highway 1012 S.)

Tillamook County **Department of** Community **Development:**

Director: Sarah Absher **Building Division** (503) 842-3407 **Planning Division** (503) 842-3408 **Septic Systems Division** (503) 842-3409

Water:

Neskowin Regional Water District 47880 South Beach Rd. P.O. Box 823, Neskowin, OR 97149 (503) 392-3966 nrwd.embarqspace.com



Sewer:

Neskowin Regional Sanitary Authority 47880 South Beach Rd.

Neskowin, OR 97149 (503) 392-3404



Nestucca Valley Sanitary Service 31405 Highway 101 S.

Drawer A, Hebo, OR 97122 (503) 392-3438 nvssgarbage.com



Nestucca Valley School District 36925 Highway 101 S. Cloverdale, OR 97122 (503) 392-3435 nestucca.k12.or.us

Neskowin Valley School

(private pre-K through 8th grade) Head of School: Jon Paxman 10005 Slab Creek Rd. Neskowin, OR 97149 (503) 392-3124 neskowinvalleyschool.com



Post Office:

48990 U.S. 101, Neskowin, OR 97149, (503) 392-4466

Advisory Committee



Community Involvement: Neskowin Citizens Planning

President: Chair Randall Koch, randallkoch1@me.com

Neskowin Community Association President: Robin Crowell

robin.crowell@penwool.com neskowincommunity.org

Nesko Women's Club P.O. Box 75

Pacific City, OR 97135 President: Jeanette Miller (503) 965-4540



Rentals & Homes Neskowin • Pacific City

www.neskowinbeachvacations.com Reservations 1-888-720-2154 • 503-392-4355





LET "SOMEDAY" BE TODAY.

Take the first step towards furthuring your education.
There is a pathway for everyone, let us help you find your success.

Accommodations, RV Park & Camping Directory

ACCOMMODATIONS Grey Fox, Inc.

Family owned/operated, we have managed vacation rentals for 25+ years and offer various rental options including cottages, luxury homes, townhouses and ocean front condos. Many are pet friendly! Neskowin is a beach front community in one of the most picturesque locations on the Oregon Coast. Stroll through our lovely village or walk our beautiful, unspoiled beach. Step out of the hustle and bustle of your busy life into this relaxed and friendly community. Open daily for your convenience, our office hours vary from season to season but someone is always available on an emergency basis. Come visit Neskowin, Oregon today! 888-720-2154, 503-392-4355, www.neskowinbeachvacations.com

Happy Camp Hideaway Resort

Celebrating 20 Years! A quiet and unspoiled location on beautiful Netarts Bay close to crabbing, clamming, hiking and other recreational activities. Originally built in 1902, this upgraded resort provides one of the most unique lodging experiences on the Oregon Coast. There are 8 rentals in the beach front resort including 5 bedroom Homestead House (the oldest structure in Netarts), and 1 and 2 bedroom cabins. Nearby, we feature vacation homes that are well-appointed with luxury amenities. With 28 rentals to choose from, we accommodate groups of all sizes, including weddings, family reunions and company gatherings. 503-842-5953

Ocean Inn

Family owned/operated. Oceanfront lodging. 10 condolike units w/pristine beach steps from your door. Rooms feature balconies or decks w/ocean views, full kitchens or kitchenettes, wood stoves, luxury linens & more. 32 Laneda Ave, Manzanita OR • 503-368-7701 www.oceaninnatmanzanita.com reservations@oceaninnatmanzanita.com

Sheltered Nook On Tillamook Bay

A Tiny Home Lodging Experience. Featuring six uniquely-themed tiny homes. Each tiny home is 385-square-feet of living space and are fully furnished with locally-made furniture, a TV, and all the cooking utensils you may need during your stay. Perfect for families, couples, and anyone interested in a thoughtful and respectful way of life. 7860 Warren Street, Bay City, OR 97107, 503-805-5526, www. shelterednook.com

Sunset Vacation Rentals

We provide privately owned short-term beach vacation homes in Manzanita, NeahKahNie, Rockaway Beach and Twin Rocks, OR. Amenities include oceanfront and oceanview properties, pool tables, ping-pong tables, saunas, hot tubs, personal jetted tubs and WiFi. 1-800-883-7784 • www.ssvr.com

The Terimore

Renowned as one of the most beautiful areas on the Oregon Coast, Three Capes Scenic Loop is the home of The Terimore, Lodging by the Sea. Located off the beaten path in Netarts, OR, just 6 miles west of Tillamook, The Terimore rests in the heart of natural scenic beauty. It's an excellent location to rest, relax and enjoy your next escape to the Oregon Coast. Clean, Comfortable & Affordable Lodging. Spectacular Bay & Ocean Views. Kitchen units w/fireplaces available. Cable Television. Wi-Fi in most units. Pet-friendly rooms available. 503-842-4623 www.terimoremotel.com, info@terimoremotel.com.

Western Royal Inn

Robert and Debra Casey welcome you to Tillamook. Our motel is just a short drive, or walk, to popular restaurants, food carts, brew pubs and shopping. We are also close to Tillamook's famous tourist attractions, recreation, fishing and hunting areas, plus ocean beaches. 1125 N Main Ave. Tillamook, OR • 503-842-8844 • www.wwesternroyalinn.net

RV PARKS / CAMPING Barview Jetty County Campground

Located 1½ miles N. of Garibaldi on Hwy 101, this 160 acre campground is located along the beautiful Pacific Ocean beach. The campground offers excellent surf & jetty fishing, scuba diving, surfing, sightseeing and beachcombing opportunities. Reservable community shelter for group functions, playground, restrooms & showers; 6 cabins / 73 full hook-up RV sites / 272 tent sites. Reservations: 503-322-3522

Cape Kiwanda Rv Park & Market Place

Family owned/operated. Located adjacent to Cape Kiwanda State Park & Recreation Area. Full service RV hookups, furnished modern cottages, rustic camping cabins, tenting. Indoor pool, spa, exercise room. Complimentary Wi-Fi, clubhouse, coin operated laundry. Doryland Pizza on site. Video Lottery, "Live Beach Camera."

Phone: 1-503-965-6230 • Fax: 1-503-965-6235 33305 Cape Kiwanda Drive, P.O. Box 129, Pacific City, OR 97135 • info@ckrvr.com • www.capekiwandarvresort.com

Jetty Fishery

Rustic Camping (RV/Tenting/Cabins) and marina on the mouth of beautiful Nehalem Bay. Views of the ocean, bay, mountains, and river with access to Boat Rentals/Launching/Moorage, Crabbing, Fishing, Clamming, Seal Watching. Water, power, restrooms, coin operated showers & private beach just 3 miles north of Rockaway Beach. 27550 Hwy 101 North, Rockaway Beach, OR 97136 – 503-368-5746 – www.jettyfishery.com

Kelly's Brighton Marina

Open daily. Located just off Hwy. 101 on beautiful Nehalem Bay between Wheeler and Rockaway Beach. Waterfront RV park & tent camping. Reserve at www.kellysbrightonmarina. com or call 503-368-5745. You'll always feel welcome in the warm, friendly and fun atmosphere of this location. Enjoy boating, fishing, and the best crabbing on the Oregon Coast. Featuring salmon fishing, dock crabbing, fresh seafood, live crab. Boat rentals available. BAIT-TACKLE 29200 Hwy. 101 N Rockaway Beach, OR

Kilchis River County Campground

Located 5 miles NE of Tillamook off of Alderbrook Loop Rd. This 1110 acre campground is nestled in a beautiful wooded valley along the Kilchis River. There is great river access to launch a drift boat or play in and also a play ground and open meadow. Restrooms & showers; 63 RV/tent sites. Reservations: 503-842-6694 • http://reservations.co.tillamook.or.us

Trask River County Campground

Located 12 miles E. of Tillamook. Trask River County Campground is located at the confluence of the South & Main Trask River in a beautiful evergreen forest. The campground allows river viewing as well as access for anglers. There is also a play center and open meadow. A great campground for families. Restrooms, 112 RV/tentsites. Reservations: 503-842-4559 http://reservations.co.tillamook.or.us

Webb County Campground

Located in Pacific City across the road from the beach at Cape Kiwanda Recreation Area. The campground offers easy access to the beach for surf fishing, dory boat launching, surfing and beachcombing. Restrooms & showers; 8 RV sites and 30 tent sites. Reservations: 503-965-5001 http://reservations.co.tillamook.or.us

Whalen Island County Campground

Located 4.5 miles N. of Cape Kiwanda on the Three Capes Scenic Loop in Pacific City area. Surrounded by the Sand Lake Estuary to the South and Clay Meyers State Park to the North. Great bird watching, clamming, fishing and hiking opportunities. Restrooms; 34 RV/tent sites. Reservations: 503-965-6085 http://reservations.co.tillamook.or.us

Woods County Campground

Located on the S. bank of the Big Nestucca River in Pacific City. Woods County Campground offers great bank fishing and river access as well as being 5 minutes from the beach. Restrooms; 5 RV sites and 7 tent sites. For more camping information call the park directly or visit www.co.tillamook. or.us/gov/parks. Reservations: 503-965-5001 http://reservations.co.tillamook.or.us



In the Heart of 3 Capes Loop









5105 Crab Ave. West Netarts, Oregon 97143 503-842-4623 info@terimoremotel.com www.terimoremotel.com

Key Services

Airports Nehalem Bay State Airport

A 2,350-foot runway that can handle single-engine aircraft. The airstrip does not have an attendant. It is located near Nehalem Bay State Park and six primitive campsites. The airstrip is used by recreational pilots. For more information, call Oregon Department of Aviation, (800) 874-0102.

Pacific City Airport

The 1,875-foot runway is located next to the Nestucca River. It has been in its present location since the 1920s. For more information, call Oregon Department of Aviation, (800) 874-0102.

Port of Tillamook Bay Airport

A 5,001-foot main runway with an alternate runway of 2,900 feet plus taxiways are offered to pilots using this airport. Spaces are available at the site, as well as AV gas and 100 LL fuel adjacent to RV Park. Meeting space available in a newly renovated 3,100 SF space with a pilot's area, public lounge, and training room with management space. For more information, call the airport in Tillamook, (503) 842-7152, or visit

www.potb.org/tillamook-airport.htm.

Ambulance Services

For an ambulance, call 9-1-1

Tillamook Regional Medical Center

(503) 842-4444

Tillamook Ambulance, a department of Tillamook Regional Medical Center

(503) 815-2257

Arts Organizations

Bay City Arts Center

5680 A Street, Bay City, OR 97107-9625 (503) 377-9620 Website: baycityartscenter.org

The Center for Contemplative Arts

Underhill Plaza, Manzanita Ave. & Division St., Manzanita Lola Sacks, Coordinator (503) 368-6227 Email: contemplativearts.lola@gmail.com

Website: neahkahnie.net/cca

Community Arts Project

PO Box 248 Cloverdale OR 97112 www.communityartsproject.net Nicola Harrison Executive Director 503-550-9655

Neskowin Chamber Music

(503) 965-6499 P.O. Box 1044, Pacific City, OR 97135 Concerts held at The Chapel at Camp Wi-Ne-Ma on Wi-Ne-Ma Road off Highway 101 north of Neskowin, OR Website: neskowinchambermusic.org

Hoffman Center

P.O. Box 678, 594 Laneda Avenue, Manzanita, OR 97130 (503) 368-3846

Email: hoffmancenter@nehalemtel.net Website: hoffmanblog.org

Monday Musical Club of Tillamook

6415 Westwood Ct., Tillamook, OR 97141, (503) 842-2078 Email: info@mondaymusicalclub.com Website: mondaymusicalclub.com Oregon Coast Children's Theatre P.O. Box 538, Toledo, OR 97391 (503) 790-0952 Email:oregoncoastchildrenstheatre@gmail.com Website: oregoncoastchildrenstheatre.com

Pacific City Arts Association

P.O. Box 644, Pacific City, OR 97135 Website: pacificcityarts.org

Sitka Center for Art and Ecology

P.O. Box 65, 56605 Sitka Dr., Otis, OR 97368 (541) 994-5485

Website: www.sitkacenter.org, E-mail: info@sitkacenter.org

Tillamook Association for the Performing Arts

P.O. Box 571, 1204 12th St., Tillamook, OR 97141 (503) 842-6305

Email: info@tillamooktheater.com Website: tillamooktheater.com

Tillamook Community Band

903 Williams Ave., Tillamook, OR 97141 (503) 842-4285, Email: pwoods@oregoncoast.com

Tillamook County Arts Network

P.O. Box 116, Tillamook, OR 97141 Website: tillamookcountyarts.org

Art Ranch

39450 North Fork Rd., Nehalem, OR 97131 (503) 368-7160

Business Resources

CHAMBERS OF COMMERCE/ BUSINESS ORGANIZATIONS

Manzanita Business Alliance

P.O. Box 781, Manzanita, OR 97130 (503) 368-6609 Email: info@exploremanzanita.com Website: exploremanzanita.com

Manzanita Visitors Center

31 Laneda / P.O. Box 781, Manzanita, OR 97130 (503) 812-5510 Email: manzanitachamber@gmail.com Web: http://exploremanzanita.com/

Pacific City-Nestucca Valley Chamber of Commerce

P.O. Box 1078, Pacific City, OR 97135 (503) 392-4340 Email: pcnvchamber@gmail.com Website: http://tillamookcoast.com

Rockaway Beach Chamber of Commerce

Little Red Caboose at the Wayside 103 S. 1st Street, Rockaway Beach, OR 97136 (503) 355-8108 Website: rockawaybeach.net

E-mail: info@rockawaybeach.net

3705 Highway 101, Tillamook, OR 97141, (503) 842-7525 Website: tillamookchamber.org E-mail: info@tillamookchamber.org

Tillamook Area Chamber of Commerce

Business Services

Columbia-Pacific Economic Development District (Col-Pac EDD)

(503) 397-3099

Website: www.nworegon.org E-mail: mbmcarthur@nworegon.org

Economic Development Council

4506 Third St., Tillamook, OR 97141 (503) 842-8222 ext. 1420 Website: edctc.com **Business Oregon Headquarters:** 775 Summer St. NE, Suite 200, Salem, OR 97301-1280 (503) 986-0123 Melanie Olson, Regional Business Development Officer (503) 801-7155 Website: oregon4biz.com

Oregon Secretary of State, Corporation Division Business Related Services

Public Service Building Suite 151 255 Capitol St. NE, Salem OR 97310 (503) 986-2200, Website: filinginoregon.com

Oregon State Employment Department

875 Union St. NE, Salem 97311, (800) 237-3710 Website: www.oregon.gov/employ/pages/default.aspx

Worksource Oregon

Tillamook Office, 2101 5th Street, Tillamook, OR 97141 (503) 842-4488 Website: worksourceoregon.org

Service Corps of Retired Executives (SCORE)

620 SW Main, Suite 303, Portland, OR 97205 (503) 326-5211, Website: scorepdx.org

Fire Departments

Bay City Volunteer Fire Department

9390 4th Street, Bay City, OR 97107 Darrell Griffith, Chief, (503) 377-0233 www.facebook.com/baycityfire

Garibaldi Fire Department

107 6th Street, Garibaldi, OR 97118, (503) 322-3635

Nehalem Bay Fire & Rescue District

36375 Hwy 101 N., Nehalem, OR 97131 (503) 368-7590, Perry Sherbaugh, Chief Website: nehalembayfirerescue.org

Nestucca Rural Fire Protection District

30710 Hwy. 101 S, P.O. Box 189, Cloverdale, OR 97112 (503) 392-3313, Website: nrfpd.com

Netarts-Oceanside Rural Fire Protection District

1235 5th St Loop, Netarts, OR (503) 842-5900

Rockaway Beach Volunteer Fire Department

276 Hwy 101 S., Rockaway Beach, OR 97136 (503) 355-2291

Tillamook Fire District

2310 4th Street, Tillamook, OR 97141, (503) 842-7587 Dale Kamrath, Interim Chief Website: tillamookfiredistrict.com

Fraternal Organizations

Eagles Lodge

209 Stillwell Ave., Tillamook, OR 97141, (503) 842-4101

Eastern Star Silver Wave Order

Silverwave Chapter #18 1904 1/2 2nd St. Tillamook, OR 97141

Elks Lodge

1907 Third St., Tillamook, OR 97141, (503) 842-6623 Website: elks.org/lodges/home.cfm?LodgeNumber=1437

Independent Order of Odd Fellows, 94 Tillamook Lodge

P.O. Box 44, Tillamook, OR 97141-0044

Knights of Columbus

2411 5th St, Tillamook, OR 97141 Contact Sacred Heart Church, (503) 842-6647

Masonic Lodge No. 57, Tillamook

1904 1/2 Second St., Tillamook, OR 97141 (503) 842-4652, Secretary Del Burk Meeting Day and Time: 2nd & 4th Wednesday of each month 7 p.m.

Masonic Lodge No. 102, Wheeler & Bay City

63 U.S. 101 N., Wheeler, OR 97147 (503) 368-6010, Secretary Lloyd Seely Iseely@nehamlemtel.com Meeting Day and Time: 1st Tuesday of each month 7 p.m.

Moose Lodge

1706 Second St., Tillamook, OR, (503) 842-2862 Website: facebook.com/tillamook.mooselodge

Rotary Club of Tillamook

The Rendezvous, 214 Pacific Ave., Tillamook, OR 97141 Meets Tuesdays at noon

Tillamook County Shrine Club

Contact Jesse Exton, 503-812-5729 jess.exton@charter.net

Golf Courses

Alderbrook Golf Course

7300 Alderbrook Rd., Tillamook, OR 97141 (503) 842-6413

Features include an 18-hole, par 71 public course, pro shop and restaurant.

Website: alderbrookgolfcourse.com

Manzanita Golf Course

908 Lakeview Drive, Manzanita, OR 97130 (503) 368-5744, Features include a nine-hole, par 32 course.

Neskowin Marsh Golf Course

48405 Hawk Drive, Neskowin, OR 97149, (503) 392-3377 Features include a nine-hole, par 35 course.

Church Directory

CLOVERDALE

St. Joseph's Catholic Church
34560 Parkway Dr, P.O. Box 9
Cloverdale, OR
(503) 392-3685
Stjosephcloverdale@gmail.com
Rev. Jim Dieringer
Mass Schedule:
Saturday 5:30 p.m.
Reconciliation 5 p.m.
Sunday 9:30 a.m.,
Thursday 9:30 a.m.
We welcome everyone.

GARIBALDI

North Coast Christian Church 309 3rd St., (503) 322-3626 Sunday Worship Service 10:30 a.m. We invite you to join us.

PACIFIC CITY

Visit us on Facebook.

Nestucca Seventh Day Adventist Church

Pastor Greg Brothers
541-994-6096
Worship Service:
9:30 a.m. Saturday
Bible Study: 10:45 a.m. Saturday
Fellowship Lunch (1st & 3rd
Saturday of the month)
Website http://lincolncity22.
adventistchurchconnect.org/
Located near Pacific City on
Highway 101 between Brooten
Rd (cutoff to Pacific City) and
Hudson House Bed & Breakfast

Nestucca Valley Presbyterian Church

35305 Brooten Road (503) 965-6229 Pastor Rev. Ben Dake nestuccavalleypc.org Weekly Bible study Fridays at 10 a.m. Open communion the first Sunday of each month.

Open communion the first Sunday of each month. Regular services Sunday 10 a.m. Everyone is welcome.

Pacific Coast Bible Church

Adjacent Post Office
Pastor Dan Mason 503-965-7222
Summer Schedule:

May 24th thru Labor Day

Sunday Worship – 8:30 a.m. and 10 a.m. Sunday School All Ages – 11:15 a.m.

Winter Schedule:

Sunday Worship – 9:30 a.m. Sunday School All Ages – 11:15 a.m. All Welcome - Nursery Provided www.pacificcoastbiblechurch.com

ROCKAWAY BEACH

St. Mary By The Sea
Catholic Church
275 S. Pacific St.
(mailing: P. O. Box 390)
(503-355-2661)
e-mail: stmarys1927@gmail.com
Pastor: Rev. Amal Irudayaraj
Parochial Vicar:
Fr. MacDonald Akuti
Mass Schedule: Saturday (5:30 p.m.)
Sunday (8:30 a.m.) (10:30 a.m.)
Weekdays: Monday thru Friday
(9:30 a.m)
Confessions: Saturday (5 p.m.)

TILLAMOOK

Sunday (8:00 a.m.)

Bethel Baptist Church (CBA)

5640 U.S. 101 S. (2 miles south of Tillamook), (503) 842-5598 Sunday School for all ages 9:45 a.m. Morning Worship 11 a.m. Evening Study 6 p.m. Nursery provided for all services. Everyone welcome!

Church of Christ Tillamook

2506 1st Street
(503) 842-4393
Preacher: Larry Owens
Sunday: Adult Classes &
Children's Sunday School 10 a.m.
Worship Service: 11 a.m.
Sunday Evening Worship 6 p.m.
Everyone is welcome!
Enter to worship...
Leave to serve.

Church of the Nazarene

2611 3rd, (503) 842-2549 Pastor Josh Myers Sunday Services: 9:30 a.m. and 11 a.m. Sunday School: 9:30 a.m. and 11 a.m. Something for all ages! Tuesdays: Celebrate Recovery 5:30 p.m. Wednesdays: Connect Groups including Teen Fellowship 6:30p.m. - 8 p.m. Find us on Facebook to join our Sunday Services "live" www.tillamooknazarene.com We welcome you to join us as we worship together.

Redeemer Lutheran Church (LCMS)

302 Grove Ave. (503) 842-4823 Sunday Services: Adult Bible Class and Sunday School 9:30 a.m. Divine Worship 10:30 a.m. Pastor Beck Vicar Brinkert

Seventh-Day Adventist Church

2610 1st St., (503) 842-7182 www.tillamookadventist.net Pastor Tim Mayne Saturday services: Sabbath School, Children & Adults 9:30 a.m. Worship Service 10:40 a.m. Bible Study Tues 7 p.m. Herald Center Handicap accessible All are welcome

Sacred Heart Catholic Church

2411 Fifth St. (mailing: 2410 Fifth St.) (503) 842-6647 e-mail: sacredheart2405@gmail.com www.tillamooksacredheart.org Pastor: Rev. Amal Irudayaraj Mass Schedule: Saturday (5:30 p.m.) Sunday (9:30 a.m.) (Spanish 12 p.m.) Weekdays: Monday thru Friday (8 a.m.) Friday (Spanish 6:30 p.m.) Confessions: Saturday (4 pm) Friday (5 pm) by appt. Sunday (11 am) by appt.

St. Peter Lutheran Church (ELCA)

401 Madrona at 4th St., (503) 842-4753, Pastor Lori Blake. Traditional Sunday morning worship 11 a.m. You are warmly invited to join us.



Peace I leave with you;
My (perfect) peace I give to you;
not as the world gives do I give
to you. Do not let your heart be
troubled, nor let it be afraid.
(Let My perfect peace calm you
in every circumstance and give
you courage and strength for
every challenge.)

John 14:27 (AMP)

H48717

Key Services

Government

COUNTY

OSU Extension Office - 4-H/Master Gardeners

2204 Fourth St., Tillamook, OR, (503) 842-3433 Website: extension.oregonstate.edu/tillamook

Assessment and Taxation

Denise Vandecoevering, assessor/tax collector 1st Floor, Tillamook County Courthouse 201 Laurel Ave., Tillamook (503) 842-3400, Toll-free (800) 488-8280, ext. 4002 Website: www.co.tillamook.or.us/qov/A&T

Board of Commissioners

Board: David Yamamoto, Bill Baertlein, Mary Faith Bell 2nd Floor, Tillamook County Courthouse 201 Laurel Ave., Tillamook (503) 842-3403, Toll-free (800) 488-8280 Website: www.co.tillamook.or.us/gov/Bocc

Circuit Court for the State of Oregon

1st Floor, Tillamook County Courthouse 201 Laurel Ave., Tillamook, (503) 842-2596

Commission on Children and Families (CCF)

Mailing address: 201 Laurel Ave., Tillamook, OR 97141 Office address: 2210 Fifth St., Tillamook (503) 842-1812, E-mail: tcccf@co.tillamook.or.us

Community Development (Planning)

Sarah Absher, director 1510 B Third Street, Tillamook, (503) 842-3408 Website: www.co.tillamook.or.us/gov/ComDev/

County Clerk

Tassi O'Neil 1st Floor, Tillamook County Courthouse 201 Laurel Ave., Tillamook, (503) 842-3402 Toll-free (800) 488-8280, ext. 4000 Website: www.co.tillamook.or.us/gov/Clerk

County Counsel

William K. Sargent, 2nd Floor, Tillamook County Courthouse 201 Laurel Ave., Tillamook, (503) 842-3404

District Attorney

William Bryan Porter 2nd Floor, Tillamook County Courthouse 201 Laurel Ave., Tillamook, (503) 842-3410

Child Support Section, DA's Office

(503) 842-3411, Victims Assistance (503) 842-1241

Emergency Communications

P.O. Box 911, Tillamook, OR 97141 (503) 842-3446, Fax (503) 815-2779 9-1-1 Center non-emergency (503) 815-1911 Emergency 9-1-1

Emergency Management

Gordon McCraw, director 5995 Long Prairie Rd., Tillamook, OR 97141 (503) 842-3412 E-mail: gmccraw@co.tillamook.or.us

Tillamook County Fairgrounds

P.O. Box 455 4603 E. Third St., Tillamook, OR 97141 (503) 842-2272 Website: tillamookfair.com

County Jail

5995 Long Prairie Rd., Tillamook, OR, (503) 842-3422 Website: tillamooksheriff.org/Division-Jail.html

Justice Court

Ryan C. Connell, Justice of the Peace 2nd Floor, Tillamook County Courthouse, 201 Laurel Ave., Tillamook (503) 842-3416 Website: www.co.tillamook.or.us/gov/jc

Juvenile Department

Star Felty, director 2nd Floor, Tillamook County Courthouse 201 Laurel Ave., Tillamook, (503) 842-3417 24-hour crisis response: (503) 815-1911 or 9-1-1

Tillamook County Parks

Delbert F. Schleichert, director
Office: Barview Jetty County Park
P.O. Box 63/8000 Cedar St., Rockaway Beach, OR 97136
Maintenance center:
(503) 322-3477 —
Monday-Friday, 8 a.m. to 4:30 p.m.
Reservations and registration:
(503) 322-3522
Hours: Monday-Saturday, 8 a.m. to 4:30 p.m.
(November-April); Monday-Sunday, 6 a.m.
to 12:30 p.m. (May-October)
Website: www.co.tillamook.or.us/ gov/parks
E-mail: parks@co.tillamook.or.us

Parole and Probation

5995 Long Prairie Rd., Tillamook, OR 97141 (503) 842-8871

Personnel

Mona Hamblen, H.R. director 1st Floor, Tillamook County Courthouse 201 Laurel Ave., Tillamook, (503) 842-3418

Public Works

503 Marolf Loop, Tillamook, OR 97141 (503) 842-3419 Email: pubwks@co.tillamook.or.us Website: www.co.tillamook.or.us/gov/pw

Recycling/ Solid Waste

Tillamook County Public Works 503 Marolf Loop, Tillamook, OR 97141 County solid waste program manager David McCall (503) 815-3975 E-mail: recycle @co.tillamook.or.us

BETSY JOHNSONState Senator - District 16

District Office:

53894 Airport Rd. (P.O. Box R) Scappoose, OR 97056 Phone: 503,543,4046

Fax: 503.543.5296

sen.betsyjohnson@oregonlegislature.gov



Salem Office:

900 Court Street NE S-209 Salem, OR 97301 Phone: 503.986.1716 sen.betsyjohnson@oregonlegislature.gov

Sheriff

Andy Long 5995 Long Prairie Road, Tillamook, OR 97141 (503) 842-2561, Website: tillamooksheriff.org

Surveyor

Michael Rice Mailing Address: 201 Laurel Ave., Tillamook Located at: 1510 Third St., 2nd Floor, Tillamook (503) 842-3423, Toll-free (800) 488-8280, Ext. 3423

Treasurer

Shawn Blanchard 2nd Floor, Tillamook County Courthouse, 201 Laurel Ave., Tillamook (503) 842-3425 Accounting (503) 842-3401 Payroll (503) 842-3447

STATE

Adult & Family Services

4670 Third St., Tillamook (503) 842-4453

Children's Services

4670 Third St., Tillamook (503) 842-5571

Employment Department

3600 Third. St., Tillamook (503) 842-4488

Fish and Wildlife Department

4907 Third St., Tillamook (503) 842-2741

Cedar Creek Hatchery

33465 Highway 22, Hebo (503) 392-3485

Trask Fish Hatchery

15020 Chance Rd., Tillamook (503) 842-4090

Trask Rearing Pond

26915 Trask River Rd., Tillamook (503) 842-7456

River and fishing conditions

(503) 368-5670

Department of Forestry

5005 Third St., Tillamook (503) 842-2545 Woodcutting and industrial closures (503) 842-2548

Department of Motor Vehicles

308 Evergreen Dr., Tillamook (503) 842-4192

NW Senior & Disability Services

4670 Third St., Tillamook (503) 842-2770

Oregon State Police

5995 Long Prairie Rd., Tillamook Police services (503) 842-4433 Other business, Monday-Friday, 8 a.m. to 5 p.m. (503) 842-2899

Vocational Rehabilitation

4670 Third St., Tillamook, (503) 842-7873

HELP & HOPE

Resources & Support for Anyone, Anytime

Tillamook (24 hr)

800-962-2851 or 503-842-8201

(servicio en español)

Veterans/Military - 800-273-8255 ext. 1

CodeGreenCampaign.org
Safe Call Now 206-459-3020
Fire/EMS "Share the Load" 888-731-3473
Copline/Law Enforcement 800-267-5463
Coast Guard - cgsuprt.com - 855-247-8778
Lines for Life - 877-273-8255
Youth Lines for Life - 877-968-8491

Text teen2teen@839863; online chat @OregonYouthline.org

Red Nacional para la Prevención de Suicidio (888) 628-9454 (servicio en español)

Problem Gambling - 877-695-4648 Treatment is FREE www.OPGR.org

Feeling Lonely? Someone to talk to, call Oregon Warmline - 800-698-2392

Oregon Senior Peer Outreach 833-736-4676 - toll free, referral line



SOS Tillamook

SUPPORT • OVERCOME • STRENGTHEN

Prevention Program of Tillamook Family Counseling Center

sostillamook.org • 503-842-8201

Key Services

FEDERAL

USDA Service Center

Natural Resources Conservation Service, Farm Service Agency, Soil and Water Conservation

6415 Signal St., Tillamook, OR 97141 (503) 842-2848 Fax (503) 842-2760

Energy Department

Bonneville Power Administration/Tillamook Substation (503) 842-6223 Fire only (503) 842-7587

U.S. Forest Service

Hebo Ranger District P.O. Box 235, 31525 Highway 22, Hebo, OR 97122 (503) 392-3161 Website: www.fs.fed.us/r6/siuslaw

U.S. Department of the Interior— Bureau of Land Management

4610 Third St., Tillamook, OR 97141 (503) 815-1100

Marine Weather Information

(503) 322-3234

Coast Guard Lifeboat Station

(503) 322-3531

Hospitals / Clinics

Tillamook Regional Medical Center

1000 Third St., Tillamook, OR 97141 (503) 842-4444 Toll-free 800-356-0460 Website: www.adventisthealth.org

Adventist Health Medical Group -Manzanita Urgent, Primary and Specialty Care

10445 Neahkahnie Creek Road Manzanita, OR 97130 (503) 368-6244 www.adventisthealth.org

Tillamook County Community Health Center

801 Pacific Ave., Tillamook (503) 842-3900 TTY: (800) 528-2938 www.tillamookchc.org

Tillamook County Community Health Center North County Clinic

276 U.S. Highway 101 S., Rockaway Beach (503) 355-2700 Toll Free: 800-528-2938 TTY: 800-735-2900 www.tillamookchc.org

Tillamook County Community Health Center South County Clinic

34335 U.S. Highway 101, Cloverdale (503) 392-4200 Toll Free: 800-528-2938 TTY:800-735-2900 www.tillamookchc.org

Tillamook Medical Plaza

1100 Third St., Tillamook, OR (503) 446-6073

Website: http://nwregionalheart.com/our-locations/tillamook

Rinehart Clinic

230 Rowe St., Wheeler, OR 97147 (503) 368-5182, Toll-free (800) 368-5182 Website: rinehartclinic.org

Adventist Health Medical Group

Bayshore Medical, Pacific City 38505 Brooten Rd. Suite A, Pacific City, OR 97130 (503) 965-6555 Website: adventisthealth.org

Libraries

Tillamook County Library

Main Branch, 1716 Third St., Tillamook. Monday through Thursday, 9 a.m. to 9 p.m. Friday and Saturday, 9 a.m. to 5:30 p.m. (503) 842-4792 Website: tillamook.plinkit.org/

Manzanita Branch

571 Laneda Ave., Manzanita Monday, Wednesday and Friday, noon to 5 p.m., Tuesday and Thursday, noon to 8 p.m., Saturday, 10 a.m. to 3 p.m. (503) 368-6665

South Tillamook County Branch

6200 Camp St., Pacific City Monday, Thursday and Friday, noon to 5 p.m., Tuesday and Wednesday, noon to 8 p.m., Saturday, 10 a.m. to 3 p.m. (503) 965-6163

Garibaldi Branch

Garibaldi City Hall, 107 Sixth St., Garibaldi Monday—Friday, noon to 5 p.m., Saturday, 10 a.m. to 3 p.m. (503) 322-2100

Bay City Branch

Bay City Community Hall, 5525 B St., Bay City Tuesday—Friday, noon to 5 p.m., Saturday, 10 a.m. to 3 p.m. (503) 377-0231

Rockaway Beach Branch

120 N. Coral, Rockaway Beach. Monday–Friday, noon to 5 p.m. Saturday, 10 a.m. to 3 p.m. (503) 355-2665

Museums

Garibaldi Museum

112 Garibaldi Ave., Garibaldi, OR 97118
(503) 322-8411
Website: garibaldimuseum.com
Hours of Operation: April through October
Thursday - Monday, 10 a.m. to 4 p.m.
Weekends: March & November, 10 a.m. to 4 p.m.
By Appointment: Dec., Jan., Feb.
Admission: \$4 per Adult, \$3 for Seniors (62+),
\$4 for Children 11 to 18 yrs. old,
Children under 10 years and younger are free.
Groups of 10+ \$2.50 each. School Groups \$1.00 each

International Police Museum

Open daily May-Sept, Mon-Fri: Oct-Apr 212 N. Hwy 101, P.O. Box 165, Rockaway Beach, OR 97136 enter through police dept. lobby Website: internationalmuseum.org Book School Tours: (503) 459-6056

Latimer Quilt and Textile Center

2105 Wilson River Loop, Tillamook, OR 97141 (503) 842-8622 Website: latimerquiltandtextile.com Summer Hours (Apr-Oct) Mon.-Fri. 10-5, Sat.-Sun. 12-5 Winter Hours (Nov-Mar) Tue-Fri 10-4, Sat 12-4, Closed Sun-Mon Closed on major holidays. Please call to confirm. Admission: \$4, \$3 Seniors, members and children 12 and under free. For groups of 10 or more admission is \$3 each

Tillamook Air Museum

6030 Hangar RD Tillamook, OR 97141 (503) 842-1130 Website: tillamookair.com

Tillamook County Pioneer Museum

2106 Second St., Tillamook, OR 97141
(503) 842-4553
Email: director@tcpm.org
Website: tcpm.org
Hours: Tuesday through Sunday, 10 a.m. to 4 p.m.
Closed Mondays and major holidays.
Admission: \$4 adults, \$3 seniors,
\$1 children ages 10-17, children under 10 - free.
Tillamook Co. Pioneer Assoc. members - free,
Friends of the Pioneer Museum - free.
The Research Library is open for use by appointment only.
Research fees are \$30 per hour.

News Media

Headlight Herald

1908 Second St., Tillamook, OR 97141
Mail to: P.O. Box 444, Tillamook, OR 97141
(503) 842-7535, Toll-free (800) 275-7799
Website: tillamookheadlightherald.com
Publisher/Editor: Joe Warren, jwarren@countrymedia.net
Display Advertising:
Katherine Mace, headlightads@countrymedia.net
Legal Advertising: legals@orcoastnews.com
Classified Advertising: classifieds@orcoastnews.com

North Coast Citizen

1908 Second St., Tillamook, OR 97141 Mail to: P.O. Box 355, Manzanita, OR 97130 Phone: (503) 842-7535 Fax: (503) 842-8842 Website: northcoastcitizen.com Publisher: Joe Warren, jwarren@countrymedia.net Display Advertising: Katherine Mace, headlightads@countrymedia.net

Pacific City Sun

P.O. Box 1085/34950 Brooten Road, Suite C, Pacific City, OR 97135, (503) 801-5221 Website: pacificcitysun.com





Tillamook • Rockaway Beach • Mobile Clinic



Your Pathway to Wellness

Quality Healthcare Services

- Behavioral/Mental Health
- CDL Exams
- Dental/Oral Health
- Environmental Health Food, Water, Lodging, Restaurants
- Health Insurance Assistance
- HIV/AIDS Assistance
- Immunizations
- Nutrition & Health Education
- Pediatric All Ages
- Primary & Family Health Care
- Public Health/Home Visits
- Spanish Interpretation
- Support Services
- Veteran's Services
- WIC Women, Infants & Children Nutrition Services
- Women's Health

Private Insurance • Medicaid • Medicare • Veterans

Call Today for an Appointment Se habla Español

www.tillamookchc.org

Central County Health Center
801 Pacific Ave Tillamook
(503) 842-3900 or 1-800-528-2938 |
TTY: Oregon Relay 1-800-735-2900
Hours: M- F 7:00 am—8:00 pm

North County Health Center
276 U.S. HWY. 101 S. Rockaway Beach
(503) 355-2700 or 1-800-528-2938
TTY: Oregon Relay 1-800-735-2900
Call for hours

Health Center Mobile Clinic
Rotating locations
(503) 392—4200 or 1-800-528-2938
TTY: Oregon Relay 1-800-735-2900
Call for hours & locations

KTII FM-AM

KTIL-95.9FM and KTIL-1590AM, Oldies 105.5FM, Rock 94.3FM 170 W. Third St., Tillamook, OR 97141 Mail to: P.O. Box 40, Tillamook, OR 97141 (503) 842-4422, Website: ktil-radio.com

Coast Community Radio

KMUN 91.9fm, KTCB 89.5fm, KCPB 90.9fm 1445 Exchange Ave., Astoria, OR 97103 Mail to: P.O. Box 269, Astoria, OR 97103 (503) 325-0010 Website: coastradio.org Email: kmun@kmun.org

Nonprofit Organizations

A Place of Our Own Inc

101 Madrona Avenue, Tillamook, OR 97141 (503) 842-7071

Alcoholics Anonymous

(503) 842-8958

American Association of University Women

P.O. Box 227, Rockaway Beach, OR 97136 Website: http://tillamook-or.aauw.net/

American Red Cross

Oregon Trail Chapter 3131 N. Vancouver Avenue, Portland, OR, 97227 (503) 284-1234 Website: redcross.org/or/portland

The Arc of Tillamook County

PO Box 232 Tillamook, OR 97141 Thrift Store: Kit and Caboodle 1911 1st St. Tillamook OR 97141. (503) 842-8875

Bay City's Pearl and Oyster Music Festival

P.O. Box 3133 Bay City OR 97107, (503) 931-9721

CASA of Tillamook County Inc

(Court Appointed Special Advocates) 2515 3rd Street, Room 1, Tillamook, OR 97141 (503) 842-8432 Email: casa@oregoncoast.com

Community Action Resource Enterprises (CARE)

2310 1st St. Suite 2, Tillamook, OR 97141 Administration and emergency assistance, (503) 842-5261

Healthy Start program

(503) 842-2773, Website: careinc.org

CART'M Recycling

P.O. Box 122, 34995 Necarney City Rd., Manzanita, OR 97130 (503) 368-7764 Email: info@cartm.org, Website: cartm.org

Emergency Volunteer Corps of Nehalem Bay

Linda Kozlowski, President Email: lindak@nehalemtel.net, Website: http://evcnb.org/

Eugene Schmuck Foundation

P.O. Box 21, Manzanita, OR 97130-0021

Fairview Grange

1100 Hwy 101 N., Tillamook, OR 97141 (503) 815-2800, Email: fariviewgrange@gmail.com

Food Roots

P.O. Box 1275, 1906 3rd St. Ste B, Tillamook, OR 97141 (503) 815-2800, Email: office@foodrootsnw.org Website: foodrootsnw.org

Friends of Cape Meares Lighthouse

P.O. Box 262, Netarts, OR 97143 Website: capemeareslighthouse.org Email: capemeareslighthouse@earthlink.net

Friends of NCRD

P.O. Box 521, Nehalem, OR 97131 (503) 368-7008 Website: ncrd.org/about-us/friends-of-ncrd/

Friends of Netarts Bay Watershed Estuary Beach and Sea

P.O. Box 152, Netarts, OR 97143 Website: netartsbaytoday.org

Fulcrum Community Resources

38755 Reed Road, Nehalem OR 97131 (503) 368-6874, (503) 368-6294 Email: info@fulcrumresources.org Website: fulcrumresources.org

Gary Anderson Open Inc.

12860 Hobsonville Point Drive Bay City, OR 97107 (503) 322-3331

Habitat for Humanity International Inc.,

6500 Williams, PO Box 3013, Bay City, OR 97107 Phone: (503) 842-7472 Fax: (503) 842-9244

Email: habitat@tillamookhabitat.org Website: tillamookhabitat.org

Tillamook Habitat for Humanity ReStore

6500 Williams, Bay City, OR 97107 (503) 377-0204, Email: habitat@tillamookhabitat.org

Kiawanda Community Center

34600 Cape Kiwanda Drive, Pacific City, OR 97135 (503) 965-7900, Email: Kiawanda98@yahoo.com Website: kiawanda.com/

Lower Nehalem Community Trust

P.O. Box 496, Manzanita, OR 97130 (503) 368-3203 Website: nehalemtrust.org E-mail: Inct@nehalemtel.net

Lower Nehalem Watershed Council

P.O. Box 249, Nehalem, OR 97131 (503) 368-7424 Website: http://lnwc.nehalem.org/ E-mail: Inwc@nehalemtel.net

Marie Mills Center Inc

1800 Front Street, Tillamook, OR 97141 (503) 842-2539, Website: mariemillscenter.com

Master Gardener Association Tillamook County

OSU Extension Service 2204 Fourth Street, Tillamook, OR 97141 (503) 842-3433

Website: extension.oregonstate.edu/tillamook/mg/tcmga

Meals for Seniors, Inc.

P.O. Box 852, Rockaway Beach, OR 97136, (503) 355-2180

Mudd-Nick Foundation

P.O. Box 1078, Manzanita, OR 97130 (503) 368-5205, Website: muddnickfoundation.org

NeahCasa

38755 Reed Road, Nehalem, OR 97131 (503) 368-6294, Website: http://neahcasa.org

Nehalem Bay Senior Affairs Forum

P.O. Box 876, Manzanita, OR 97130, (503) 368-5297

Nehalem Valley Historical Society

225 Laneda Ave., Manzanita, OR 97130 Mail to: P. O. Box 704 Email: info@nehalemvalleyhistory.org Website: nehalemvalleyhistory.org

Nestucca Anglers

P.O. Box 178, Hebo, OR 97122

Netarts Community Club

P.O. Box 12, Netarts, OR 97143, (503) 842-4652

North Coast Down Syndrome Network

P.O. Box 421, Nehalem, OR 97131 503) 368-6892, Website: northcoastdsn.org

North Coast Salmon & Steelhead Enhancement Fund

P.O. Box 333, Tillamook, OR 97141

Oregon Food Bank

1760 Wilson River Loop, Tillamook, OR 97141 Mail to: P.O. Box 1344, Tillamook, OR 97141 (503) 842-3154, Ext. 1, 2 or 3, Fax: 503-842-1900

Oceanside Community Club Event Hall

1550 Pacific Avenue, Oceanside, OR 97141 Mail to: P.O. Box 329, Oceanside, OR 97141 (503) 815-1177, Website: oceansidehall.com

Oregon Coast Scenic Railroad

Buy tickets online or call 1-888-71-TICKETS, tickets are also sold on the train in the Green Caboose. Railroad information: (503)842-7972 Garibaldi Depot: The Garibaldi Depot is located on the Tillamook

Bay side of Highway 101 across from Dairy Queen in Garibaldi. The Depot is located next to Lumberman's Park. The train loads at next to Engine #90 in on the corner of 3rd Street and Highway 101 in Garibaldi.

Nearby address: 204 American Ave Garibaldi, Oregon 97118 Rockaway Beach Depot: Located next to Red "Visitor Information" Caboose along Highway 101 in Rockaway beach. Nearby address: 125 Oregon Coast Hwy in Rockaway Beach. Wheeler Depot: Located in Wheeler on the Nehalem bay side of the road across from the Old Wheeler Hotel. Nearby address: 580 Marine Drive, Wheeler. Email: Info@OregonCoastScenic.org

Website: ocsr.net

Made for more friendship



We were all made for more. More weekends. More challenges. More hugs. More happiness. At Adventist Health, we're all about helping you achieve total health. Because we believe every person's healthy mind, body and spirit contribute to the health of the communities we serve. For you and all your family's needs—across every age and stage of life.



You were made for more, so learn more. **AdventistHealthTillamook.org**

Oregon Hunters Association, Tillamook Chapter

(503) 842-7733

Chapter meetings are held the 3rd Monday, 7 p.m., Tillamook PUD. Website: oregonhunters.org

Oregon Shores Conservation Coalition

(503) 754-9303

Tillamook County Coordinator Mike Hryekewicz c/o CoastWatch, 605 S.E. 37th Ave., Portland, OR 97214 Website: oregonshores.org

Oregon Small Woodlands Association

Tillamook County Chapter, Chapter President Scott Simmons Email: simmons@oregoncoast.com Website: oswa.org/chapters/tillamookcounty.html

Pacific City Dorymen's Association

P.O. Box 72, Pacific City, OR 97135, Website: pcdorymen.com

Pine Grove Community House Inc.

225 Laneda Avenue, Manzanita, OR 97130 (503) 368-7463, Website: thepinegrove.org

Sandlake Grange

20855 Sandlake Road, Cloverdale, OR 97112, (503) 965-6113

Tides of Change

P.O. Box 187/1902 Second St., Tillamook, OR 97141 (503) 842-9486, (800) 992-1679 Website: tidesofchangenw.org, email info@timesofchangenw.org

Tillamook Anglers Inc

7510 Trask River Road, Tillamook, OR 97141 (503) 842-6519, Website: ifish.net/Tillanglers.html

Tillamook Animal Shelter

P.O. Box 1314 . Tillamook, OR 97141 Currently located at Tillamook County Transfer Station on Eckloff Road in Tillamook. By appointment only. For appointments or more information contact Maria Nagy (503) 812-0105, Email: tillamookanimalshelter@gmail.com Website: tillamookanimalshelter.org

Tillamook Beekeepers Assoc.

www.tillamookbeekeepers.org, (719) 896-0000

Tillamook Early Learning Center

1100 Miller Avenue, Tillamook, OR 97141 (503) 842-5730 Website: tillamookelc.org/

Tillamook Bay Community College Foundation, Inc.

4301 Third St., Tillamook, OR 97141 (503) 842-8222

Website: gftpln.org/Home.do?orgld=6333

Tillamook Bay Watershed Council

4000 Blimp Blvd. #440, Tillamook, OR 97141 (503) 322-0002 Email: tillamookbaywatershedcouncil@gmail.com

Tillamook County Amateur Radio Emergency Services

Contact Gordon McCraw Email: gordon.mccraw@gmail.com Website: k7moo.org

Tillamook County Citizens for Human Dignity

(503) 398-5223 or (503) 812-8959

Tillamook County Family YMCA

610 Stillwell Ave., Tillamook, OR 97141 (503) 842-9622 Website: tillamookymca.org

Tillamook County Futures Council Foundation

P.O. Box 6, Nehalem OR 97131 (503) 368-6770, (877) 814-2669 Website: tillamookfutures.org

Tillamook County Historical Society

P.O. Box 123, Tillamook, OR 97141 Website: tcpm.org/tchs.htm

Tillamook County Outdoor School

P.O. Box 4, Cloverdale, OR 97112 Website: outdoorschool.org

Tillamook County Pioneer Association

2106 2nd Street, Tillamook, OR 97141 (503) 842-4553, Website: tcpm.org/tcpa.htm

Tillamook County Rodeo Association

P.O. Box 65, Tillamook, OR 97141 Mickey Hays at (503) 930-7656 Website: tillamookrodeo.com

Tillamook County Special Olympics

Local Program Coordinator: DeWanna Zeller (503) 842-8201 ext 334, P.O. Box 227, Rockaway, OR 97136 Website: soor.org

Tillamook County United Way

P.O. Box 476, 2211 11th St., Tillamook, OR 97141 (503) 842-7528 Website: tillamookcountyunitedway.org

Tillamook Estuaries Partnership

P.O. Box 493/613 Commercial St., Garibaldi, OR 97118 (503) 322-2222, Website: tbnep.org

Tillamook Family Counseling

906 Main Ave., Tillamook, OR 97141 (503) 842-8201, (800) 962-2851

Tillamook Forest Heritage Trust

45500 Wilson River Highway, Tillamook, OR 97141 (503) 815-6800 Website: tillamookforestcenter.org

Tillamook Gun Club

9645 South Prairie Road, Box 403, Tillamook, OR 97141 (503) 842-4056

Tillamook Pilots Association Inc

(503) 815-1560, Bill Goodman, Website: tillamookpilots.org Email: tillamookpilots@bluefox.org

Tillamook Police Cadet Association

207 Madrona Avenue, Tillamook, OR 97141 (503) 842-2522

Tillamook Serenity Club

5012 3rd St., Tillamook, OR 97141-2925 Mail to: P.O. Box 1023, Tillamook, OR 97141-2925 (503) 842-1115 Website: www.tillamookserenityclub.com/

Tillamook Swiss Society

4605 Brookfield Ave., Tillamook, OR 97141 Mail to: P.O. Box 548, Tillamook, OR 97141, (503) 812-7186

United Paws of Tillamook

P.O. Box 159, Tillamook, OR 97141 (503) 842-5663, Email: unitedpaws@hotmail.com Website: unitedpaws.wordpress.com

White Clover Grange

36585 Highway 53, Nehalem, OR 97131 (503) 368-5674 Website: whiteclovergrange.com



COUNTY PARKS WITH CAMPGROUNDS - See Page 30

BEACHES, RECREATIONAL DAY-USE AREAS Anderson Hill County Park

Located south of Tillamook on Long Prairie Road (503) 322-3522

Features include hiking, biking, horseback riding and picnicking.

Bavocean Peninsula

Located on Bayocean Rd 7.3 miles North of Hwy 131, Tillamook, (503) 322-3522 Features include hiking, beach access and bird watching.

Cape Kiwanda Recreational Area

Located on Cape Kiwanda Road in Pacific City (503) 322-3522 Features include beach access, public restroom, hiking and surfing.

Happy Camp Access

Located north of Netarts on SR 131 (503) 322-3522 Features include beach access and public restroom.

Little Nestucca Park

Located north of Neskowin on Meadowloop Road, one-quarter mile east of U.S. 101 (503) 322-3522 Features include river access, fishing and picnicking.

Mugg Park

Located on Brooten Road in Cloverdale. (503) 322-3522. Features include handicap fishing dock, public restroom and picnicking.

Netarts Community Park

Located on Park Street in Netarts. (503) 322-3522 Features include picnicking and basketball court.

Roy Creek Park

Located on Foss Road, 4 miles east of Miami-Foley Road in Nehalem. (503) 322-3522 Features include river access, boat launch, public restroom and picnicking.

Key Services Post Offices

Tillamook Tidewater Access

Located on Hwy. 131, quarter-mile west of Bayocean Road, west of Tillamook

(503) 322-3522

Features include handicap fishing pier and public restroom.

Wilson River Park

Located 12 miles east of Tillamook on Hwy. 6 (503) 322-3522. Features include river access, fishing, swimming and picnicking.

STATE PARKS Bob Straub Park

Located off U.S. Highway 101 on Cape Kiwanda Dr., Pacific City, (800) 551-6949 Features include beach access, picnicking, wildlife watching and

Cape Kiwanda State Natural Area

Located off U.S. Highway 101, one mile north of Pacific City (800) 551-6949

Features include wildlife watching, hiking and beach access.

Cape Lookout State Park

Located off U.S. Highway 101 on Hwy. 6, 12 miles southwest of Tillamook. Information only (800) 551-6949 or (503) 842-4981. Reservations (800) 452-5687 Features include camping sites with full hookups, tent sites, cabins, yurts, hiker/biker sites and a reservable meeting hall.

Cape Meares State Scenic Viewpoint

Located off U.S. 101, 10 miles west of Tillamook on the north end of Three Capes Scenic Loop. General information (800) 551-6949. Tour scheduling (503) 842-2244, Special events (503) 842-3182. Features include the Octopus Tree, wildlife watching, nature trails, picnicking, informational kiosk and gift shop.

Manhattan Beach State Recreation Site

Located off U.S. Highway 101, 2 miles north of Rockaway Beach. (800) 551-6949, Day-use only. Features include picnic tables and beach access.

Munson Creek State Natural Site

Located off U.S. Highway 101, 6 miles south of Tillamook. Turn east on Munson Creek Road for 2 miles.

(800) 551-6949. Features include Munson Creek Falls, wildlife watching, picnic areas and walking trails. There's no water or restroom at the site. The road is narrow, with no turnaround for RVs.

Nehalem Bay State Park

Located off U.S. Highway 101, 3 miles south of Manzanita Junction. Information only (800) 551-6949 or (503) 368-5154. Reservations (800) 452-5687, Features include a horse camp, electrical sites and yurts.

Neskowin Beach State Recreation Site

Located off U.S. Highway 101 in Neskowin. Features include beach access, fishing and restrooms.

Oceanside Beach State Recreation Site

Located off U.S. Highway 101, 11 miles west of Tillamook, (800) 551-6949. Features include beach access, wildlife watching and restrooms.

Bav City

9220 Fifth St., Bay City, OR 97107, (503) 377-2595

Cloverdale

34480 U.S. Highway 101 S., Cloverdale, OR 97112 (503) 392-3393

Garibaldi

511 Acacia St., Garibaldi, OR 97118 (503) 322-3675

Hebo

31155 U.S. Highway 101 S., Hebo, OR 97122 (503) 392-3137

Manzanita

370 Laneda Ave., Manzanita, OR 97130 (503) 368-6110

Neskowin

49880 U.S. Highway 101 S., Neskowin, OR 97149 (503) 392-4466

Nehalem

12810 H St., Nehalem, OR 97131 (503) 368-6109

Netarts

P.O. Box 84, 1355 Phelps St., Netarts, OR 97143 (503) 842-6973

Oceanside

1540 Pacific Ave., NW, Oceanside, OR 97134 (503) 842-9478

Pacific City

35230 Brooten Rd., Pacific City, OR 97135 (503) 965-6293

Rockaway Beach

105 N. Third Ave., Rockaway Beach, OR 97136 (503) 355-2111

Tillamook

2200 First St., Tillamook, OR 97141 (503) 842-2517

Wheeler

500 Nehalem Blvd., Wheeler, OR 97147 (503) 368-5073

Recreation Programs

North County Recreation District (NCRD)

36155 9th St./P.O. Box 207, Nehalem OR 97131 Office - (503) 368-7008 Aguatics Center - (503) 368-7121 Fitness Center – (503) 368-4595 Website: ncrd.org

Rockaway Beach Parks & Recreation

P.O. Box 5/276 Hwy 101 S., Rockaway Beach, OR 97136 (503) 355-2291, www.rockawaybeachor.us

610 Stillwell Avenue, Tillamook, OR 97141 (503) 842-9622 www.tillamookymca.org

Outdoor Recreation

Big Spruce RV Park & Boat Rentals

6.5 miles west of Tillamook 4850 Netarts Hwy. W, Tillamook, OR (503) 842-7443

Boat rentals, crabbing & clamming equipment, bait. Oregon

Coast Rail Riders

5400 Hayes Oyster Dr, Bay City, OR 97107 Open May 16 to October 4, 2020 in Bay City Open May 23 to October 4,2020 in Wheeler www.ocrailriders.com, (541) 786-6165

Wheeler Marina

278 Marine Dr, Wheeler, OR 97147 Located on Nehalem Bay. Kayaks and stand up paddle boards for sale/rent, crab boats for rent, and mooring available. Fishing/ crabbing licenses and tackle for sale. Crab cooking facilities. www.wheelermarina.com (503) 368-5780

Road Conditions

Nixle / Tillamook County Emergency Management

Website: https://local.nixle.com/tillamook-county-emergencymanagement

Road Status Information for county roads:

Public Road Information Line: (503) 842-3451

(Updated when needed by the Road Department during work hours).

Road Status Information for State Highways (ODOT):

In state: (503) 588-2941 Out of state: 1-800-977-6368

Oregon State Highway road conditions Oregon Department of Transportation **Trip-Check Traveler Information System**

(503) 588-2941, tripcheck.com

Schools

CENTRAL COUNTY Tillamook School District #9

2510 First Street, Tillamook, OR 97141 (503) 842-4414 Website: tillamook.k12.or.us/

Tillamook Options Program, Alternative public school

2515 Third St., Tillamook, OR 97141 Mail to: 6825 Officers Row, Tillamook, OR 97141 (503) 842-7538

Tillamook High School

2605 12th St., Tillamook, OR 97141 (503) 842-2566

Tillamook Junior High School

3906 Alder Lane, Tillamook, OR 97141 (503) 842-7531

East Elementary School

3905 Alder Lane, Tillamook, OR 97141 (503) 842-7544

Liberty Elementary School

1700 Ninth St., Tillamook, OR 97141 (503) 842-7501

South Prairie School

6855 South Prairie Rd., Tillamook, OR 97141 (503) 842-8401

NORTH COUNTY

Neah-Kah-Nie School District No. 56

504 N. Third Ave., Rockaway Beach, OR 97136 Mail to: P.O. Box 28, Rockaway Beach, OR 97136 (503) 355-2222

Neah-Kah-Nie High School

24705 U.S. Highway 101 N., Rockaway Beach, OR 97136 (503) 355-2272

Neah-Kah-Nie Middle School

25111 U.S. Highway 101 N., Rockaway Beach, OR 97136 (503) 355-2990

Garibaldi Grade School

604 Cypress St., Garibaldi, OR 97118 (503) 322-0311

Nehalem Elementary School

36300 Eighth St., Nehalem, OR 97131 (503) 368-5185

SOUTH COUNTY

Nestucca Valley School District No. 101

36925 U.S. 101 S., Cloverdale, OR 97112 Mail to: P.O. Box 327, Hebo, OR 97112 (503) 392-4892

Nestucca Junior/Senior High School

34660 Parkway Dr., Cloverdale, OR 97112 Mail to: P.O. Box 38, Cloverdale, OR 97112 (503) 392-3194

Nestucca Valley Elementary School

36925 U.S. 101 S., Cloverdale, OR 97112 (503) 392-3435

EARLY CHILDHOOD PROGRAMS Caring Options

3600 E. Third St., Suite C, Tillamook, OR 97141 (503) 842-3267

Cedar Creek Child Care Center

30720 Highway 101, Cloverdale, OR 97112 (503) 392-4449

Website: cedarcreekchildcarecenter.com

Child and Family Development Programs Head Start Community Action Team North County Center Neah-Kah-Nie Head Start

P.O. Box 502, 36050 10th St., Nehalem, OR 97131 (503) 368-5103

Central County Center Tillamook Head Start

P.O. Box 713/1100 Miller Ave., Tillamook, OR 97141 (503) 842-5180

South County Center Nestucca Valley Head Start

24730 U.S. Highway 101 S., Beaver, OR 97108 Mail to: P.O. Box 177, Beaver, OR 97108 (503) 398-5175

Healthy Start

2211 11th St., Tillamook, OR 97141, (503) 842-2773

Little Clipper Preschool

2203 Fourth St., Tillamook, OR 97141 (503) 842-4544

Neskowin Valley School, Preschool

10005 Slab Creek Rd., Neskowin, OR 97149 (503) 392-3124

New Discoveries Preschool

P.O. Box 191/36511 Ninth St., Nehalem, OR 97131 (503) 368-3468

Northwest Regional Education Service District

P.O. Box 416, 2410 Fifth St., Tillamook, OR 97141 (503) 842-8423

Neah-Kah-Nie Pre-K Program

504 N. Third Ave., Rockaway Beach, OR 97136 Mail to: P.O. Box 28, Rockaway Beach, OR 97136 (503) 355-2222

Tillamook Early Learning Center Tillamook Early Childhood Education Center

1100 Miller Ave., Tillamook, OR 97141 (503) 842-5730

Tillamook County Family YMCA Child Care Programs

610 Stillwell Ave., Tillamook, OR 97141 (503) 842-9622

PRIVATE SCHOOLS

Fire Mountain School

6505 Elk Flat Rd., Arch Cape, OR 97102, (503) 436-2610

Neskowin Valley School

10005 Slab Creek Rd., Neskowin, OR 97149, (503) 392-3124

Pacific Christian School

2203 Fourth St., Tillamook, OR 97141 (503) 842-4727

Tillamook Adventist School

4300 12th St., Tillamook, OR 97141 (503) 842-6533

COMMUNITY COLLEGE

Tillamook Bay Community College

4301 Third St., Tillamook, OR 97141 Phone (503) 842-8222, Toll-free (888) 306-8222 Fax (503) 842-2214 Website: tillamookbay.cc

Senior Services

Faith In Action

1000 Third St., Tillamook, OR 97141 (503) 815-2272

Website: www.tcgh. com/faith-in-action.php

Northwest Oregon Housing Authority

147 S. Main Ave., Warrenton, OR 97146 Mail to: P.O. Box 1149, Warrenton, OR 97146 (503) 861-0119, Toll-free (888) 887-4990 Website: nwoha.org

Northwest Senior and Disability Services

5010 E. Third St., Tillamook, OR 97141 (503) 842-2770, Fax (503) 842-6290 Website www.nwsds.org

Meals on Wheels Program

delivers to all of Tillamook County. Meal sites open (except holidays):

- Pacific City at Kiawanda Community Center, Monday through
- Tillamook Senior Center, Monday through Friday
- St. Mary's by the Sea Catholic Church, Rockaway Beach, Friday
- United Methodist Church, Nehalem, Tuesday and Thursday.

Senior Citizen Drop-In Center

316 Stillwell, Tillamook, OR 97141

Service Clubs

AAUW Tillamook Branch

https://tillamook-or.aauw.net/

Kiwanis Club of Manza-Whee-Lem

(North County – Manzanita, Wheeler and Nehalem) P.O. Box 281, Nehalem, OR 97131

Kiwanis Club, Tillamook

P.O. Box 941, Tillamook, OR 97141

Lions Club, Garibaldi

P.O. Box 597, Garibaldi, OR 97118, (503) 322-2457

Lions Club, Nestucca Valley

P.O. Box 177, Cloverdale, OR 97112, (971) 998-6385

Lions Club, Rockaway Beach

268 S. Anchor St., Rockaway Beach, OR 97136 (503) 355-2199

Rotary Club

P.O. Box 201, Tillamook, OR 97141

Veterans of Foreign Wars (VFW) Bay City Post

(503) 377-4085

Veterans of Foreign Wars (VFW) Nehalem Bay Post (503) 368-5467

We're better than a bank. We're a **family**.



As a not-for-profit financial cooperative, our only goal is to help our member/owners succeed financially. Join Raymond, James, Shantelle, Shelley, and Zaheen, who have enjoyed 34 combined years as Fibre Family members.





www.tlcfcu.org **503.842.7523** 1510 3rd St. Tillamook







Transit Services

Tillamook County Transportation District

3600 Third St., Suite A, Tillamook, OR 97141 (503) 815-8283

Website: tillamookbus.com

Office hours: Mon.-Fri., 8 a.m. to 5 p.m.

Transit Center: corner of Second Street and Laurel Avenue, across from the courthouse. Buses run five fixed routes in Tillamook County Monday through Saturday. Bus service is available between Tillamook and Portland, as well as between Manzanita and Cannon Beach, seven days a week.

Dial-A-Ride

(503) 842-8283, (800) 815-8283

Hours: Monday - Friday, 8 a.m. to 5 p.m. Operated on a first-come, first-served basis. Some areas manned by volunteers. Call for

Utilities

ELECTRICITY

Tillamook People's Utility District

P.O. Box 433, 1115 Pacific Ave., Tillamook, OR 97141 (503) 842-2535, (800) 422-2535 Office Hours: Monday-Friday, 8 a.m. to 5 p.m. Website: www.tpud.org Emergency Services (after hours, weekends and holidays): (503) 842-2122, (800) 842-2122 Service area: From Neskowin in South County, including Slab Creek, to SR 53 in North County, including Manzanita and Neah-Kah-Nie.

REFUSE

Tillamook County Transfer Station

(main transfer station in the county) 1315 Ekloff Rd. (off Tillamook River Road. 3 miles south of Tillamook) Hours: 8 a.m. to 4 p.m., seven days a week (503) 842-2431.

Manzanita Transfer Station

Located off Necarney City Road (between Manzanita and Nehalem)

Winter hours (first Monday after Labor Day weekend until Memorial Day weekend): Thursday-Sunday, 10 a.m. to 4 p.m. Summer hours (Memorial Day weekend through Labor Day weekend): Thursday-Monday, 10 a.m. to 4 p.m. (503) 368-7764

Website: cartm.org

Pacific City Transfer Station and Recycling Center

Located on Brooten Road (503) 965-6898 or (503) 815-3975 Friday-Sunday, 9 a.m. to 4 p.m. Sun. & Mon. 1 to 4 p.m.

SOLID WASTE

City Sanitary Service

Services Tillamook city and the central county area (excluding Oceanside), 2303 11th St., Tillamook, OR 97141, (503) 842-6262 Email: contact@CitySanitaryService.com Website: www.citysanitaryservice.com

Western Oregon Waste (WOW)

Waste and recycling service for north Tillamook County (866) 908-1183

Nestucca Valley Sanitary Service

Sanitary service for the south county area (south of Cape Lookout), Drawer A 31405 U.S. 101 S., Hebo, OR 97122 (503) 392-3438 Website: www.nvssgarbage.com

Oceanside Sanitary

Sanitary service for the Oceanside area P.O. Box 282, Oceanside, OR 97134 (503) 842-2282

R Sanitary

Sanitary service for north county, including Rockaway Beach, Garibaldi and Bay City P.O. Box 198, Garibaldi, OR 97118 (503) 355-2522

TELEPHONE

Charter / Spectrum

1014 Pacific Avenue, Tillamook, OR 97141 (888) 438-2427

CenturyLink 1-888-650-6750

RTI Nehalem Telecom

Mailing Address: P.O. Box 100, Nehalem, OR 97131 (503) 368-5116 Tech: (503) 368.9595 Toll Free: (800) 350.5036

Website: www.nehalemtel.net

Tillamook Wastewater Treatment Plant

210 Laurel Ave., Tillamook, OR 97141 (503) 374-1827, Fax: (503) 842-3445

Water Districts

Baseline Water District

(503) 842-4255 (Brickyard Rd)

Bay City Water Department

(503) 377-2288

Beaver Water District

24570 1/2 Hwy 101 S., Beaver, OR 97108 (503) 398-5300

Cloverdale Water District

5450 Hwy 101 South, Cloverdale, OR 97112 (503) 392-3515

Cole Creek Water District

(503) 842-3540, Curl Road area

Fairview Water District #11

(503) 842-4333, East of Marolf Loop, Wilson River Loop to Trask River Road

Falcon Cove Water District

(503) 436-2759

Fitzpatrick Water District

(503) 842-7726 (South off Gienger Rd)

Garibaldi Water Department

(503) 322-3327

(Miami River Rd MP 0 TO MP 1) **Hebo Water District**

(503) 392-6100

Horizon View Hills Water

(503) 392-3050 (North of Winema)

Hunt Water District

(503) 842-4877 (McCormick Loop)

Hwy 101 South Water District

(503) 842-2835

(E. off Hwy 101 @ Trask River on North end of bridge)

Juno Hill Water Co.

(503) 842-2019

Kilchis Water District #12

(503) 842-2987 (Idaville area)

Latimer Road Water District

(503) 842-1252

Long Prairie Water District

(503) 842-2158

(Long Prairie Rd, Chance Rd, Brickyard Rd)

Manzanita (City of)

(503) 368-5347

Mohler Water Association

(503) 368-5662

Neah-Kah-Nie

Mountain Water District, (503) 368-7309

Nehalem Water Department

(503) 368-5155 (Bayside Gardens, Nehalem area, N Fk Nehalem Rd)

Neskowin Water Department

Proposal Rock Inn, Neskowin, OR 97149 (503) 392-3966

Netarts Water District

P.O. Box 50, Netarts, OR 97143 (503) 842-9405

Northwood Water District


(503) 842-8314, (Off Sollie Smith Rd)

Oceanside Water District

(503) 842-6462

Pacific City Joint Water-Sanitary Authority

(503) 965-6636





STAY CONNECTED WITH US!

PO Box 433 • 1115 Pacific Ave. Tillamook, OR 97141 503.842.2535 • 800.422.2535

www.tpud.org









Advertiser Directory

Accommodations

Directory Listings, 30

Grey Fox, 28

Happy Camp Hideaway, 23

Ocean Inn, 14

Sunset Vacation Rentals, 14

The Terimore Lodging by the Sea, 31

Western Royal Inn, 9

Appliances

All Star Appliance, 6

Auto Parts

NAPA Auto Parts, 3

Charter Companies

Kerri Lin Charters, **18**Siggi-G Ocean Charters, Inc., **18**

Churches

Church Directory, **33**North Coast Christian Church, **18**

Dining

Bear Creek Artichokes, **24**Blue Heron French cheese Company, **4**

Doryland Pizza, 48

Fat Dog Pizza, 21

Main Street Pizza, 21

Sand Dollar Restaurant & Lounge, **17** The Landing Restaurant & Lounge, **20**

Education

Tillamook Bay Community College, 29

Events

Bay City's Pearl & Oyster Music Festival, 20 Tillamook County Fair, 21

Financial

TLC Fibre Federal Credit Union, 43

Government

Senator Betsy Johnson, 34

Health Services

Adventist Health Tillamook Regional Medical Center, **39** Pauseful Massage & Botanicals, **14** Tillamook County Community Health Centers, **37** Tillamook Family Counseling Center – SOS Tillamook, **35**

Marina

Wheeler Marina, 11

Museum/Interpretive Center

Tillamook Forest Center, 4
International Police Museum, 17

Outdoor Recreation

Jetty Fishery, **11**Kelly's Brighten Marina, **11**Tillamook Estuary Partnership, **19**

Parks

Tillamook County Parks Department, 15

Real Estate

Macy O'Donnell, 22

RV Parks & Camping

Directory Listings, **30**Cape Kiwanda RV Resort, **48**

Seafood Market

The Spot, 19

Senior Living

Nehalem Bay House, **47** Kilchis House, **47**

Senior Services

NW Senior Disability Services, 21

Stores

Bear Creek Artichokes, 24
Beaver Firearms & Grocery, 24
Etcetera, 16
Flamingo Jim's, 2
Food Roots Local Food Market, 5
Myrtlewood Factory Outlet, 19
Trash & Treasures, 17

Winery

Nehalem Bay Winery, 15

Utilities

RTI Nehalem Telecom, **14** Tillamook PUD, **45**

Pleasant Valley Water Company

(503) 842-1103

(Clements Corner Rd-S. Prairie Rd-Pleasant Valley area)

Port of Tillamook Bay

(503) 842-2413

Rockaway Water Department

(503) 355-2982

(Spring lake to Nedonna)

Roger Line Water Users

(503) 842-7374 (Mateieck Rd)

South Prairie Water Assn.

(503) 842-6872 (South Prairie area, Tillamook River Rd, Sutton Ck Rd, Weber Rd, Bewley Ck Rd)

Tideland Water Association

(503) 368-5889 (Tideland Road, Nehalem to Mohler)

Tierra Del Mar Water

(503) 285-7165

Tillamook City Water Department

104 Stillwell Avenue, Tillamook, OR 97141 (503) 842-2343

TCCA Watermain

(503) 842-4481 (Alderbrook Loop & Juno Hill, Hwy 101 N)

Tillamook River Water District

(503) 842-7858

Tone Water District

(503) 842-2087

Watseco-Barview Water District #55

(503) 355-3311,

(Spring Lake South to Terwilliger)

West Hills Water Company

(503) 842-5115 (Deer Ridge area)

Wheeler Water Department

(503) 368-5767

Wheeler Public Works

Wheeler, OR 97147 (503) 368-4283

Wilson River Water District

735 Wilson River Loop, Tillamook, OR 97141 (503) 842-1976

Come and tour newly remodeled family-style communities at Nehalem Bay House & Kilchis House Lots of upgrades!

Call to arrange a tour today

Nehalem Bay House: 503-368-6445

Kilchis House: 503-842-2204

Spacious
one bedroom
and studio
apartments
available
now!

Private pay and Medicaid ok! Delicious prepared meals

Lots of fun activities

Excellent care

Long-term employees

Transportation


Friendship



Kilchis House 4212 Marlof Pl. Tillamook kilchishouse.org 503-842-2204



Nehalem Bay House 35385 Tohl Ave. between Nehalem & Manzanita nehalembayhouse.org 503-368-6445



















33305 CAPE KIWANDA DR. • PACIFIC CITY, OR 97135 E-mail: info@ckrvr.com www.capekiwandarvresort.com